40th Edition

FREE Regional State Map

The COLORADO Vacation Directory

Places To Stay and Fun Things To Do








www.ColoradoDirectory.com

Family Owned & Operated - Established 1980

CONTENTS

Find a Town or Area Index 4 A-Z List of Towns and Areas in Colorado & New Mexico

RV Sales, Services & Rentals6,7,8,10, 12,13,16,19,22,26



Copyright 2019 by The Colorado Vacation Directory, Inc. 5101 Pennsylvania Avenue Boulder CO 80303-2799 303-499-9343 • 888-222-4641 info@coloradodirectory.com ts reserved. No part of this publication may be reproduced or tran

All rights reserved. No part of this publication may be reproduced or transmitted in any form or by any means, without permission in writing from the publisher.

High Altitude

In Colorado's high country, skies are bluer and stars are brighter because of our altitude. Our air is thinner, with less oxygen, than at sea level, especially above 8,000 feet. Until your body adjusts, go easy on physical activity, drink more water than usual, minimize your intake of alcohol, caffeine and salty foods, and eat high carbohydrate foods, such as grains, fruits and vegetables. There is less atmosphere to screen out ultraviolet rays, so remember to use sunscreen, sunglasses, and a hat with a brim for shade. If you adopt the proper attitude toward Colorado's altitude, you and your family will have the most enjoyable vacation experience possible.

Dead Air -- Cell Phone Service

Cell phones don't always work in the mountains. If you have to use one for an emergency, a higher ridge-line will give you the best reception. (Just don't be on a ridge during a thunderstorm!) If you call 911, tell them where you are (what trail, park, peak or county).

Minimize Campfire Impacts

Campfires can cause lasting impacts to the back country. Use a lightweight stove for cooking and enjoy a candle lantern for light. Where fires are permitted, use established fire rings, fire pans, or mound fires and keep fires small.

Respect Wildlife

Never spook animals. Respect wildlife and plan ahead. Observe wildlife from a distance. Do not follow or approach them. Never feed animals. Feeding wildlife damages their health, alters natural behaviors, and exposes them to predators and other dangers. Avoid wildlife during sensitive times: mating, nesting, raising young or winter.

Leave NO Trace

Stay on existing trails, don't create any new ones. Pack out as much as you pack in.

Bicycling in Colorado

Bicyclists have all the rights and duties applicable to the driver of any other vehicle and can be penalized for violating traffic laws. Ride in the right lane and never against traffic, except when passing another vehicle, preparing for a left turn or avoiding hazards. Always ride with the flow of traffic. Ride on the paved shoulder whenever a paved shoulder suitable for Bicycle riding is present. **RULES FOR MULTI-USE TRAILS: RIDING, SKATING AND WALKING:** Travel on the right, single file, Control your speed! Don't block the trail. Never use more than one-half of the trail to allow for the flow of traffic. Never spook animals.

Visit www.TheCVD.com/funfacts/#hints for more information!

This is a unique directory. It is not and does not contain a recommendation, warranty, guaranty, inducement, or endorsement of any kind. Representations herein were supplied by the individual businesses. The Colorado Vacation Directory, Inc. does not assume any responsibility for the truth or falsity of any representation made herein or for any errors, changes, services rendered, or charges made in the use of this directory. This information was compiled as accurately as possible. Prices and services are frequently subject to change. Errors called to our attention will be corrected in our next annual edition.

The GOLORADD Experience www.ColoradoDirectory.com







Good for 12 months at 41 state parks across Colorado!



The Heart of a Colorado Vacation! Hike • Fish • Camp • Cumbres & Toltec Railroad Hunt • Bird Watch • Snowmobile • Explore! The Best Route to Scenic & Historic Colorado 800-835-1098 • www.ConejosVacation.com

Andian Springs Penrose RANCH, LLP & CAMPGROUND



cpw.state.co.us

Be Inspired to Linger

Experience Delta County - Fresh Colorado

Cedaredge • Crawford • Delta Hotchkiss • Orchard City • Paonia www.DeltaCountyColorado.com



Rescuing & Caring for Animals See 500+ Carnivores Roaming Freely www.WildAnimalSanctuary.org

HE WILD ANIMAL



Page 4

TOWN & AREA INDEX - To see regional boundaries look at map on pages 14-15

Aguilar - see Trinidad	
Aguilal - See Illilluau	25
Akron - see Fort Morgan	
ALAMOSA AREA, South Central Region	. 5
ALLENSPARK, North Central Region	
Alma - see Park County	21
Almont - see Gunnison Area	17
ANTONITO, South Central Region	. 6
Arboles - see Navajo Lake	20
Arvada - see Denver Metro Area	10
ASPEN/SNOWMASS VILLAGE, Northwest Region	6
Aurora - see Denver Metro Area	10
BAILEY/PINE AREA, North Central Region	. 6
, .	
Battlement Mesa - see Rifle Area	22
Bayfield - see Durango Area	12
Bellvue - see Poudre River Canyon	
Bent's Old Fort National Monument - see Lamar	18
Berthoud - see Loveland Area	19
Black Canyon of the Gunnison National Park	
North Entrance -	
see Crawford	. 9
see North Fork Valley	
South Entrance - see Montrose Area	20
Blue Mesa Lake - see Gunnison Area	17
BOULDER - North Central Region	. 6
Breckenridge - see Summit County	
Brighton - see Denver Metro Area	10
Broomfield - see Denver Metro Area	10
Browns Canyon National Monument - see Buena Vista Area .	. /
Brush - see Fort Morgan	13
BUENA VISTA AREA, South Central Region	. /
BURLINGTON, Eastern Region.	. 7
, 2	
Cañon City - see Royal Gorge Area	22
Canyon of the Ancients National Monument -	
see Mesa Verde Area	19
Carbondale - see Crystal River Valley	
Cascade - see Pikes Peak Area	21
Castle Rock - see Denver Metro Area	10
Cedaredge - see Grand Mesa Area	17
CHAMA, NM North Central Region	
	20
enning in north central negler first first	
Chimney Rock National Monument -	
Chimney Rock National Monument - see Pagosa Springs Area	20
Chimney Rock National Monument -	20
Chimney Rock National Monument - see Pagosa Springs Area Cimarron - see Montrose Area	20 20
Chimney Rock National Monument - see Pagosa Springs Area Cimarron - see Montrose Area Clark - see Steamboat Springs Area	20 20 24
Chimney Rock National Monument - see Pagosa Springs Area Cimarron - see Montrose Area	20 20 24
Chimney Rock National Monument - see Pagosa Springs Area Cimarron - see Montrose Area Clark - see Steamboat Springs Area Coaldale - see Royal Gorge Area	20 20 24 22
Chimney Rock National Monument - see Pagosa Springs Area	20 20 24 22 17
Chimney Rock National Monument - see Pagosa Springs Area	20 20 24 22 17 17
Chimney Rock National Monument - see Pagosa Springs Area	20 20 24 22 17 17
Chimney Rock National Monument - see Pagosa Springs Area	20 20 24 22 17 17 .16
Chimney Rock National Monument - see Pagosa Springs Area	20 20 24 22 17 17 .16 .8
Chimney Rock National Monument - see Pagosa Springs Area	20 20 24 22 17 17 .16 .8
Chimney Rock National Monument - see Pagosa Springs Area	20 20 24 22 17 17 .16 .8 10
Chimney Rock National Monument - see Pagosa Springs Area	20 20 24 22 17 17 .16 .8 10 .6
Chimney Rock National Monument - see Pagosa Springs Area	20 20 24 22 17 17 .16 .8 10 .6
Chimney Rock National Monument - see Pagosa Springs Area . Cimarron - see Montrose Area . Clark - see Steamboat Springs Area . Coaldale - see Royal Gorge Area . Collbran - see Grand Mesa Area . Colorado City - see Greenhorn Valley . Colorado National Monument - see Grand Junction . COLORADO SPRINGS METRO, South Central Region . Commerce City - see Denver Metro Area . Conejos - see Antonito . Conifer - see Bailey/Pine Area .	20 20 24 22 17 17 .16 .8 10 .6
Chimney Rock National Monument - see Pagosa Springs Area Cimarron - see Montrose Area Clark - see Steamboat Springs Area Coaldale - see Royal Gorge Area Collbran - see Grand Mesa Area Colorado City - see Greenhorn Valley Colorado National Monument - see Grand Junction COLORADO SPRINGS METRO, South Central Region . Commerce City - see Denver Metro Area Conejos - see Antonito Conifer - see Bailey / Pine Area Copper Mountain - see Summit County	20 20 24 22 17 .16 .6 .6 25
Chimney Rock National Monument - see Pagosa Springs Area . Cimarron - see Montrose Area . Clark - see Steamboat Springs Area . Coaldale - see Royal Gorge Area . Collbran - see Grand Mesa Area . Colorado City - see Greenhorn Valley . Colorado National Monument - see Grand Junction . COLORADO SPRINGS METRO, South Central Region . Commerce City - see Denver Metro Area . Conejos - see Antonito . Conifer - see Bailey/Pine Area .	20 20 24 22 17 .16 .6 .6 25
Chimney Rock National Monument - see Pagosa Springs Area . Cimarron - see Montrose Area . Clark - see Steamboat Springs Area . Coaldale - see Gyal Gorge Area . Collorado City - see Greenhorn Valley . Colorado City - see Greenhorn Valley . Colorado National Monument - see Grand Junction . COLORADO SPRINGS METRO, South Central Region . Comerce City - see Denver Metro Area . Conejos - see Antonito . Conifer - see Bailey/Pine Area . Cooper Mountain - see Summit County . Cortez - see Mesa Verde Area .	20 20 24 22 17 17 .16 .06 .6 25 19
Chimney Rock National Monument - see Pagosa Springs Area . Cimarron - see Montrose Area . Clark - see Steamboat Springs Area . Coaldale - see Grand Mesa Area . Collorado City - see Greenhorn Valley . Colorado City - see Greenhorn Valley . Colorado National Monument - see Grand Junction . COLORADO SPRINGS METRO, South Central Region . Commerce City - see Denver Metro Area . Conejos - see Antonito . Conifer - see Bailey/Pine Area . Copper Mountain - see Summit County . Cotrez - see Mesa Verde Area . Cotopaxi - see Royal Gorge Area .	20 20 24 22 17 17 .16 . 6 . 6 25 19 22
Chimney Rock National Monument - see Pagosa Springs Area . Cimarron - see Montrose Area . Clark - see Steamboat Springs Area . Coaldale - see Gyal Gorge Area . Collorado City - see Greenhorn Valley . Colorado City - see Greenhorn Valley . Colorado National Monument - see Grand Junction . COLORADO SPRINGS METRO, South Central Region . Comerce City - see Denver Metro Area . Conejos - see Antonito . Conifer - see Bailey/Pine Area . Cooper Mountain - see Summit County . Cortez - see Mesa Verde Area .	20 20 24 22 17 17 .16 . 6 . 6 25 19 22
Chimney Rock National Monument - see Pagosa Springs Area . Cimarron - see Montrose Area . Clark - see Steamboat Springs Area . Coaldale - see Grand Springs Area . Collbran - see Grand Mesa Area . Colorado City - see Greenhorn Valley . Colorado National Monument - see Grand Junction . COLORADO SPRINGS METRO, South Central Region . Commerce City - see Denver Metro Area . Conejos - see Antonito . Conifer - see Bailey/Pine Area . Copper Mountain - see Summit County . Cortez - see Mesa Verde Area . Cotopaxi - see Royal Gorge Area . CRAIG, Northwest Region .	20 20 24 22 17 17 .16 . 6 25 19 22 . 8
Chimney Rock National Monument - see Pagosa Springs Area Cimarron - see Montrose Area Clark - see Steamboat Springs Area Colldrau - see Royal Gorge Area Collbran - see Grand Mesa Area Colorado City - see Greenhorn Valley Colorado National Monument - see Grand Junction COLORADO SPRINGS METRO, South Central Region . Comerce City - see Denver Metro Area Coneigo - see Antonito Conifer - see Bailey/Pine Area Copper Mountain - see Summit County Cotopaxi - see Royal Gorge Area Cotopaxi - see Royal Gorge Area CRAIG, Northwest Region	20 20 24 17 .16 .6 .6 25 19 22 .8 .9
Chimney Rock National Monument - see Pagosa Springs Area . Cimarron - see Montrose Area . Clark - see Steamboat Springs Area . Coaldale - see Royal Gorge Area . Collbran - see Grand Mesa Area . Colorado City - see Greenhorn Valley . Colorado National Monument - see Grand Junction . COLORADO SPRINGS METRO, South Central Region . Comerce City - see Denver Metro Area . Coneigor - see Antonito . Conjer - see Bailey/Pine Area . Copper Mountain - see Summit County . Coteopaxi - see Royal Gorge Area . Cotopaxi - see Royal Gorge Area . CRAUFORD, Southwest Region . CREDE, Southwest Region .	20 24 22 17 .16 .6 25 19 22 .8 .9 .9
Chimney Rock National Monument - see Pagosa Springs Area . Cimarron - see Montrose Area . Clark - see Steamboat Springs Area . Coaldale - see Royal Gorge Area . Collbran - see Grand Mesa Area . Colorado City - see Greenhorn Valley . Colorado National Monument - see Grand Junction . COLORADO SPRINGS METRO, South Central Region . Comerce City - see Denver Metro Area . Coneigor - see Antonito . Conjer - see Bailey/Pine Area . Copper Mountain - see Summit County . Coteopaxi - see Royal Gorge Area . Cotopaxi - see Royal Gorge Area . CRAUFORD, Southwest Region . CREDE, Southwest Region .	20 24 22 17 .16 .6 25 19 22 .8 .9 .9
Chimney Rock National Monument - see Pagosa Springs Area . Cimarron - see Montrose Area . Clark - see Steamboat Springs Area . Coaldale - see Royal Gorge Area . Collbran - see Grand Mesa Area . Colorado City - see Greenhorn Valley . Colorado National Monument - see Grand Junction . COLORADO SPRINGS METRO, South Central Region . Commerce City - see Denver Metro Area . Conifer - see Bailey / Pine Area . Copper Mountain - see Summit County . Cortez - see Mesa Verde Area . Cotopaxi - see Royal Gorge Area . CRAUG, Northwest Region . CREDE, Southwest Region . CRESTED BUTTE, Southwest Region.	20 24 22 17 17 .16 .6 .6 25 19 22 .8 .9 .9 .9
Chimney Rock National Monument - see Pagosa Springs Area . Cimarron - see Montrose Area . Clark - see Steamboat Springs Area . Colldale - see Royal Gorge Area . Colldran - see Grand Mesa Area . Colorado City - see Greenhorn Valley . Colorado National Monument - see Grand Junction . COLORADO SPRINGS METRO, South Central Region . Condejos - see Antonito . Conejos - see Antonito . Conjer - see Bailey/Pine Area . Copper Mountain - see Summit County . Cotrez - see Mesa Verde Area . Cotopaxi - see Royal Gorge Area . CRAUG, Northwest Region . CREDE, Southwest Region . CREDE BUTTE, Southwest Region . Crestone - see San Luis Valley: Northern .	20 20 24 22 17 17 .16 .6 .6 25 19 22 .8 .9 .9 .23
Chimney Rock National Monument - see Pagosa Springs Area . Cimarron - see Montrose Area . Clark - see Steamboat Springs Area . Coaldale - see Royal Gorge Area . Collbran - see Grand Mesa Area . Colorado City - see Greenhorn Valley . Colorado National Monument - see Grand Junction . COLORADO SPRINGS METRO, South Central Region . Commerce City - see Denver Metro Area . Conifer - see Bailey / Pine Area . Copper Mountain - see Summit County . Cortez - see Mesa Verde Area . Cotopaxi - see Royal Gorge Area . CRAUG, Northwest Region . CREDE, Southwest Region . CRESTED BUTTE, Southwest Region.	20 20 24 22 17 17 .16 .6 .6 25 19 22 .8 .9 .9 .23
Chimney Rock National Monument - see Pagosa Springs Area . Cimarron - see Montrose Area . Clark - see Steamboat Springs Area . Coaldale - see Royal Gorge Area . Collorado City - see Greenhorn Valley . Colorado National Monument - see Grand Junction . COLORADO SPRINGS METRO, South Central Region . Condor City - see Denver Metro Area . Conejos - see Antonito . Comifer - see Bailey/Pine Area . Cooper Mountain - see Summit County . Cotrez - see Mesa Verde Area . Cotopaxi - see Royal Gorge Area . CRAIG, Northwest Region . CREDE, Southwest Region . CREEDE, Southwest Region . CRESTED BUTTE, Southwest Region . CRIPPLE CREEK, South Central Region .	20 24 22 17 .16 .8 10 .6 .5 19 22 .9 .9 .23 .9
Chimney Rock National Monument - see Pagosa Springs Area . Cimarron - see Montrose Area . Clark - see Steamboat Springs Area . Coaldale - see Grand Mesa Area . Colorado City - see Greenhorn Valley . Colorado National Monument - see Grand Junction . COLORADO SPRINGS METRO, South Central Region . Condor O SPRINGS METRO, South Central Region . Commerce City - see Denver Metro Area . Conejos - see Antonito . Conifer - see Bailey/Pine Area . Cooper Mountain - see Summit County . Cotrez - see Mesa Verde Area . Cotopaxi - see Royal Gorge Area . CRAIG, Northwest Region . CRAWFORD, Southwest Region . CREEDE , Southwest Region . CRESTED BUTTE, Southwest Region . CRIPPLE CREEK, South Central Region . CRYSTAL RIVER VALLEY, Northwest Region .	20 24 22 17 .16 .6 .6 25 19 22 .9 .9 .23 .9 .9 .9
Chimney Rock National Monument - see Pagosa Springs Area . Cimarron - see Montrose Area . Clark - see Steamboat Springs Area . Coaldale - see Royal Gorge Area . Collorado City - see Greenhorn Valley . Colorado National Monument - see Grand Junction . COLORADO SPRINGS METRO, South Central Region . Condor City - see Denver Metro Area . Conejos - see Antonito . Comifer - see Bailey/Pine Area . Cooper Mountain - see Summit County . Cotrez - see Mesa Verde Area . Cotopaxi - see Royal Gorge Area . CRAIG, Northwest Region . CREDE, Southwest Region . CREEDE, Southwest Region . CRESTED BUTTE, Southwest Region . CRIPPLE CREEK, South Central Region .	20 24 22 17 .16 .6 .6 25 19 22 .9 .9 .23 .9 .9 .9
Chimney Rock National Monument - see Pagosa Springs Area Cimarron - see Montrose Area Clark - see Steamboat Springs Area Collbran - see Grand Mesa Area Collbran - see Grand Mesa Area Colorado City - see Greenhorn Valley Colorado National Monument - see Grand Junction COLORADO SPRINGS METRO, South Central Region . Comerce City - see Denver Metro Area Conifer - see Bailey/Pine Area Copper Mountain - see Summit County Cotopaxi - see Royal Gorge Area Cotopaxi - see Royal Gorge Area CRAIG, Northwest Region CREDE, Southwest Region CRESTED BUTTE, Southwest Region CRIPLE CREEK, South Central Region CRYSTAL RIVER VALLEY, Northwest Region CUCHARA VALLEY AREA, South Central Region	20 20 24 22 17 .16 .8 10 .6 25 19 22 .9 .9 .9 .9 .9 .9 .9
Chimney Rock National Monument - see Pagosa Springs Area . Cimarron - see Montrose Area . Clark - see Steamboat Springs Area . Coaldale - see Royal Gorge Area . Colorado City - see Greenhorn Valley . Colorado National Monument - see Grand Junction . COLORADO SPRINGS METRO, South Central Region . Comerce City - see Denver Metro Area . Conejos - see Antonito . Conifer - see Bailey / Pine Area . Copper Mountain - see Summit County . Cotopaxi - see Royal Gorge Area . Cotopaxi - see Royal Gorge Area . CRAUG, Northwest Region . CREEDE, Southwest Region . CRESTED BUTTE, Southwest Region . CRESTED BUTTE, Southwest Region . CRYSTAL RIVER VALLEY, Northwest Region . CRYSTAL RIVER VALLEY, Northwest Region . CUCHARA VALLEY AREA, South Central Region . DEL NORTE, South Central Region .	20 24 22 17 17 .16 .6 25 19 22 .9 .9 .23 .9 .9 .9 .9 .9 .9 .9 .9 .9
Chimney Rock National Monument - see Pagosa Springs Area Cimarron - see Montrose Area Clark - see Steamboat Springs Area Collbran - see Grand Mesa Area Collbran - see Grand Mesa Area Colorado City - see Greenhorn Valley Colorado National Monument - see Grand Junction COLORADO SPRINGS METRO, South Central Region . Comerce City - see Denver Metro Area Conifer - see Bailey/Pine Area Copper Mountain - see Summit County Cotopaxi - see Royal Gorge Area Cotopaxi - see Royal Gorge Area CRAIG, Northwest Region CREDE, Southwest Region CRESTED BUTTE, Southwest Region CRIPLE CREEK, South Central Region CRYSTAL RIVER VALLEY, Northwest Region CUCHARA VALLEY AREA, South Central Region	20 24 22 17 17 .16 .6 25 19 22 .9 .9 .23 .9 .9 .9 .9 .9 .9 .9 .9 .9
Chimney Rock National Monument - see Pagosa Springs Area . Cimarron - see Montrose Area . Clark - see Steamboat Springs Area . Coaldale - see Royal Gorge Area . Collbran - see Grand Mesa Area . Colorado City - see Greenhorn Valley . Colorado National Monument - see Grand Junction . COLORADO SPRINGS METRO, South Central Region . Condifor - see Bailey / Pine Area . Conejos - see Antonito . Conjer - see Bailey / Pine Area . Cotper Mountain - see Summit County . Cortez - see Mesa Verde Area . Cotpoaxi - see Royal Gorge Area . CRAUGORXI See Summit County . CRAUFORD, Southwest Region . CREEDE, Southwest Region . CRESTED BUTTE, Southwest Region . CRESTED BUTTE, Southwest Region . CRYSTAL RIVER VALLEY, Northwest Region . CRYSTAL RIVER VALLEY, Northwest Region . DEL NORTE, South Central Region . Delores - see Dolores Area .	20 24 22 17 17 .16 .6 25 19 22 .9 .9 .9 .9 .9 .9 .9 .12
Chimney Rock National Monument - see Pagosa Springs Area . Clark - see Steamboat Springs Area . Coaldale - see Royal Gorge Area . Colorado City - see Greenhorn Valley . Colorado National Monument - see Grand Junction . COLORADO SPRINGS METRO, South Central Region . Condado National Monument - see Grand Junction . COLORADO SPRINGS METRO, South Central Region . Comerce City - see Denver Metro Area . Conjegs - see Antonito . Conjegs - see Antonito . Copper Mountain - see Summit County . Cotrez - see Mesa Verde Area . Cotpaxi - see Royal Gorge Area . CRAIG, Northwest Region . CREDE, Southwest Region . CRESTED BUTTE, Southwest Region . CRESTED BUTTE, Southwest Region . CRESTED BUTTE, Southwest Region . CRYSTAL RIVER VALLEY, Northwest Region . CUCHARA VALLEY AREA, South Central Region . DEL NORTE, South Central Region . DELNORTE, South Central Region . DELTA, Northwest Region .	20 20 24 22 17 17 .16 .6 25 19 22 .9 .9 23 .9 .9 .9 .12 .9
Chimney Rock National Monument - see Pagosa Springs Area . Cimarron - see Montrose Area . Clark - see Steamboat Springs Area . Coaldale - see Royal Gorge Area . Colorado City - see Greenhorn Valley . Colorado National Monument - see Grand Junction . COLORADO SPRINGS METRO, South Central Region . Condeo City - see Denver Metro Area . Conejos - see Antonito . Conifer - see Bailey/Pine Area . Copper Mountain - see Summit County . Cotopaxi - see Royal Gorge Area . CrAIG, Northwest Region . CRAWFORD, Southwest Region . CRESTED BUTTE, Southwest Region . CRESTED BUTTE, Southwest Region . CRIPPLE CREEK, South Central Region . CRYSTAL RIVER VALLEY, Northern . CRYSTAL RIVER VALLEY, Northwest Region . DELTA, Northwest Region . DELTA, Northwest Region . DELTA, Northwest Region . DENCE, METRO AREA, North Central Region	20 20 24 22 17 17 .16 .8 10 .6 25 19 22 .9 .9 23 .9 .9 .9 .9 .12 .9 10
Chimney Rock National Monument - see Pagosa Springs Area . Cimarron - see Montrose Area . Clark - see Steamboat Springs Area . Coaldale - see Royal Gorge Area . Colorado City - see Greenhorn Valley . Colorado National Monument - see Grand Junction . COLORADO SPRINGS METRO, South Central Region . Condeo City - see Denver Metro Area . Conejos - see Antonito . Conifer - see Bailey/Pine Area . Copper Mountain - see Summit County . Cotopaxi - see Royal Gorge Area . CrAIG, Northwest Region . CRAWFORD, Southwest Region . CRESTED BUTTE, Southwest Region . CRESTED BUTTE, Southwest Region . CRIPPLE CREEK, South Central Region . CRYSTAL RIVER VALLEY, Northern . CRYSTAL RIVER VALLEY, Northwest Region . DELTA, Northwest Region . DELTA, Northwest Region . DELTA, Northwest Region . DENCE, METRO AREA, North Central Region	20 20 24 22 17 17 .16 .8 10 .6 25 19 22 .9 .9 23 .9 .9 .9 .9 .12 .9 10
Chimney Rock National Monument - see Pagosa Springs Area . Clark - see Steamboat Springs Area . Coaldale - see Royal Gorge Area . Collorado City - see Greenhorn Valley . Colorado City - see Greenhorn Valley . Colorado National Monument - see Grand Junction . COLORADO SPRINGS METRO, South Central Region . Condos - see Antonito . Comerce City - see Denver Metro Area . Conejos - see Antonito . Conifer - see Bailey/Pine Area . Cooper Mountain - see Summit County . Cotrez - see Mesa Verde Area . Cotopaxi - see Royal Gorge Area . Cratage . CRAIG, Northwest Region . CREDE, Southwest Region . CREDE, Southwest Region . CREDE, Southwest Region . CRESTED BUTTE, Southwest Region . CRIPPLE CREEK, South Central Region . CRYSTAL RIVER VALLEY, Northern . CULARA VALLEY AREA, South Central Region . DELTA, Northwest Region . DENVER METRO AREA, North Central Region .	20 24 22 17 .16 .6 .25 19 22 .9 .9 .9 .23 .9 .9 .23 .9 .9 .12 .11
Chimney Rock National Monument - see Pagosa Springs Area . Cimarron - see Montrose Area . Clark - see Steamboat Springs Area . Colldra - see Royal Gorge Area . Collbran - see Grand Mesa Area . Colorado City - see Greenhorn Valley . Colorado National Monument - see Grand Junction . COLORADO SPRINGS METRO, South Central Region . Comerce City - see Denver Metro Area . Conejos - see Antonito . Conifer - see Bailey/Pine Area . Copper Mountain - see Summit County . Cotopaxi - see Royal Gorge Area . Cotopaxi - see Royal Gorge Area . CRAIG, Northwest Region . CREDE, Southwest Region . CREEDE, Southwest Region . CRESTED BUTTE, Southwest Region . CRESTED BUTTE, Southwest Region . CRYSTAL RIVER VALLEY, Northerst Region . CUCHARA VALLEY AREA, South Central Region . DEL NORTE, South Central Region . DEL NORTE, South Central Region . DENVER METRO AREA, North Central Region . DENVER METRO AREA, North Central Region . DENVER MOUNTAIN AREA, North Central Region . DENVER MOUNTAIN AREA, North Central Region . DENVER METRO AREA, North Central Region . DENVER METRO AREA, North Central Region . DENVER MOUNTAIN AREA, North Central Region . DENVER METRO AREA, North Central Region . DENVER MOUNTAIN AREA, North Central Region . DENVER METRO AREA, North Central Region	20 20 24 22 17 17 .16 .8 10 .6 25 19 22 .8 .9 .23 .9 .23 .9 .9 .23 .9 .23 .9 .23 .9 .23 .9 .23 .9 .23 .23 .23 .23 .23 .23 .23 .23 .24 .24 .25 .25 .25 .25 .25 .25 .25 .25 .25 .25
Chimney Rock National Monument - see Pagosa Springs Area . Cimarron - see Montrose Area . Clark - see Steamboat Springs Area . Colldra - see Royal Gorge Area . Collbran - see Grand Mesa Area . Colorado City - see Greenhorn Valley . Colorado National Monument - see Grand Junction . COLORADO SPRINGS METRO, South Central Region . Comerce City - see Denver Metro Area . Conejos - see Antonito . Conifer - see Bailey/Pine Area . Copper Mountain - see Summit County . Cotopaxi - see Royal Gorge Area . Cotopaxi - see Royal Gorge Area . CRAIG, Northwest Region . CREDE, Southwest Region . CREEDE, Southwest Region . CRESTED BUTTE, Southwest Region . CRESTED BUTTE, Southwest Region . CRYSTAL RIVER VALLEY, Northerst Region . CUCHARA VALLEY AREA, South Central Region . DEL NORTE, South Central Region . DEL NORTE, South Central Region . DENVER METRO AREA, North Central Region . DENVER METRO AREA, North Central Region . DENVER MOUNTAIN AREA, North Central Region . DENVER MOUNTAIN AREA, North Central Region . DENVER METRO AREA, North Central Region . DENVER METRO AREA, North Central Region . DENVER MOUNTAIN AREA, North Central Region . DENVER METRO AREA, North Central Region . DENVER MOUNTAIN AREA, North Central Region . DENVER METRO AREA, North Central Region	20 20 24 22 17 17 .16 .8 10 .6 25 19 22 .8 .9 .23 .9 .23 .9 .9 .23 .9 .23 .9 .23 .9 .23 .9 .23 .9 .23 .23 .23 .23 .23 .23 .23 .23 .24 .24 .25 .25 .25 .25 .25 .25 .25 .25 .25 .25
Chimney Rock National Monument - see Pagosa Springs Area . Clark - see Steamboat Springs Area . Coladale - see Royal Gorge Area . Collbran - see Grand Mesa Area . Colorado City - see Greenhorn Valley . Colorado National Monument - see Grand Junction . COLORADO SPRINGS METRO, South Central Region . Comerce City - see Denver Metro Area . Conejos - see Antonito . Conifer - see Bailey / Pine Area . Copper Mountain - see Summit County . Cotopaxi - see Royal Gorge Area . Cotopaxi - see Royal Gorge Area . CRAUG, Northwest Region . CREEDE, Southwest Region . CRESTED BUTTE, Southwest Region . CRESTED BUTTE, Southwest Region . CRESTED BUTTE, Southwest Region . CRYSTAL RIVER VALLEY, Northwest Region . CUCHARA VALLEY AREA, South Central Region . DEL NORTE, South Central Region . DEL NORTE, South Central Region . DENVER METRO AREA, North Central Region . DENVER MOUNTAIN AREA, North Central Region . DENVER MAEA, North Central Region . DENVER MAEA, North Central Region . DENVER METRO AREA, North Central Region . DENVER MOUNTAIN AREA, North Central Region . DENVER METRO AREA, North Central Region . DENVER METRO AREA, North Central Region . DENVER METRO AREA, North Central Region	20 20 24 22 17 17 .16 .8 10 .6 .25 19 22 .8 .9 .23 .9 .9 .9 .9 .9 .12 .9 .11 25 11
Chimney Rock National Monument - see Pagosa Springs Area . Clark - see Steamboat Springs Area . Coladale - see Royal Gorge Area . Colorado City - see Greenhorn Valley . Colorado National Monument - see Grand Junction . COLORADO SPRINGS METRO, South Central Region . Conejos - see Antonito . Conejos - see Antonito . Conejos - see Bailey / Pine Area . Cotper Mountain - see Summit County . Cortez - see Bailey / Pine Area . Cotper Mountain - see Summit County . Cortez - see Mesa Verde Area . Cotpoaxi - see Royal Gorge Area . CRAUG Northwest Region . CREEDE, Southwest Region . CREEDE, Southwest Region . CRESTED BUTTE, Southwest Region . Crestone - see San Luis Valley: Northern . CRYSTAL RIVER VALLEY, Northwest Region . CUCHARA VALLEY AREA, South Central Region . DEL NORTE, South Central Region . DEL NORTE, South Central Region . DEL NORTE, South Central Region . DENVER METRO AREA, North Central Region . DENVER METRO AREA, North Central Region . DINOSAUR AREA, NORTH Central RegionDINOSAUR AREA . DINOSAUR AREA . DENTER MOUNTAIN AREA ROIN CENTRAL REGIONDINOSAUR AREA . DINOSAUR AREA .	20 20 24 22 17 17 .16 .6 25 19 22 .9 .9 .9 .9 .9 .9 .9 .9 .12 .10 .12 .12 .12 .12 .12 .12 .12 .12
Chimney Rock National Monument - see Pagosa Springs Area . Clark - see Steamboat Springs Area . Coladale - see Royal Gorge Area . Colorado City - see Greenhorn Valley . Colorado National Monument - see Grand Junction . COLORADO SPRINGS METRO, South Central Region . Conejos - see Antonito . Conejos - see Antonito . Conejos - see Bailey / Pine Area . Cotper Mountain - see Summit County . Cortez - see Bailey / Pine Area . Cotper Mountain - see Summit County . Cortez - see Mesa Verde Area . Cotpoaxi - see Royal Gorge Area . CRAUG Northwest Region . CREEDE, Southwest Region . CREEDE, Southwest Region . CRESTED BUTTE, Southwest Region . Crestone - see San Luis Valley: Northern . CRYSTAL RIVER VALLEY, Northwest Region . CUCHARA VALLEY AREA, South Central Region . DEL NORTE, South Central Region . DEL NORTE, South Central Region . DEL NORTE, South Central Region . DENVER METRO AREA, North Central Region . DENVER METRO AREA, North Central Region . DINOSAUR AREA, NORTH Central RegionDINOSAUR AREA . DINOSAUR AREA . DENTER MOUNTAIN AREA ROIN CENTRAL REGIONDINOSAUR AREA . DINOSAUR AREA .	20 20 24 22 17 17 .16 .6 25 19 22 .9 .9 .9 .9 .9 .9 .9 .9 .12 .10 .12 .12 .12 .12 .12 .12 .12 .12
Chimney Rock National Monument - see Pagosa Springs Area . Cimarron - see Montrose Area . Clark - see Steamboat Springs Area . Coaldale - see Royal Gorge Area . Colorado City - see Greenhorn Valley . Colorado National Monument - see Grand Junction . COLORADO SPRINGS METRO, South Central Region . Condado Springs METRO, South Central Region . Condor See Antonito . Conifer - see Bailey / Pine Area . Cotopaxi - see Grean Verea . Cotopaxi - see Royal Gorge Area . CRAUG, Northwest Region . CREEDE, Southwest Region . CREEDE, Southwest Region . CRESTED BUTTE, South Central Region . CRYSTAL RIVER VALLEY, Northwest Region . CRYSTAL RIVER VALLEY, Northwest Region . CUCHARA VALLEY AREA, South Central Region . DEL NORTE, South Central Region . DELNORTE, South Central Region . DELNORTE, South Central Region . DENVER METRO AREA, North Central Region . DENVER METRO AREA, North Central Region . DENVER METRO AREA, North Central Region . DINOSAUR AREA, Northwest Region . DINOSAUR AREA, Northwest Region . Dinosaur National Monument - see Dinosaur Area . Divide - see Pikes Peak West .	20 20 24 22 17 17 .6 .6 25 19 22 .9 .9 .9 .9 .9 .12 .10 .12 .10 .25 .9 .9 .9 .9 .12 .12 .12 .12 .12 .12 .12 .12
Chimney Rock National Monument - see Pagosa Springs Area . Cimarron - see Montrose Area . Clark - see Steamboat Springs Area . Coaldale - see Royal Gorge Area . Colorado City - see Greenhorn Valley . Colorado National Monument - see Grand Junction . COLORADO SPRINGS METRO, South Central Region . Conidor : see Bailey/Pine Area . Conjos - see Antonito . Conjos - see Antonito . Conper Mountain - see Summit County . Cotreaz - see Mesa Verde Area . Cotopaxi - see Royal Gorge Area . Cratogaxi - see Royal Gorge Area . CRAWFORD, Southwest Region . CREEDE, Southwest Region . CRESTED BUTTE, Southwest Region . CRESTED BUTTE, Southwest Region . CRYSTAL RIVER VALLEY, Northwest Region . CRYSTAL RIVER VALLEY, Northwest Region . DEL NORTE, South Central Region . DEL NORTE, South Central Region . DELNORTE, South Central Region . DELVER METRO AREA, North Central Region . DENVER METRO AREA, North Central Region . DINOSAUR AREA, North Central Regio	20 20 24 22 17 .16 .6 .5 10 .6 .5 19 22 .9 .9 .9 .9 .9 .12 .11 .12 .11 .12 .12 .12 .12
Chimney Rock National Monument - see Pagosa Springs Area . Cimarron - see Montrose Area . Clark - see Steamboat Springs Area . Coaldale - see Royal Gorge Area . Colorado City - see Greenhorn Valley . Colorado National Monument - see Grand Junction . COLORADO SPRINGS METRO, South Central Region . Conidor : see Bailey/Pine Area . Conjos - see Antonito . Conjos - see Antonito . Conper Mountain - see Summit County . Cotreaz - see Mesa Verde Area . Cotopaxi - see Royal Gorge Area . Cratogaxi - see Royal Gorge Area . CRAWFORD, Southwest Region . CREEDE, Southwest Region . CRESTED BUTTE, Southwest Region . CRESTED BUTTE, Southwest Region . CRYSTAL RIVER VALLEY, Northwest Region . CRYSTAL RIVER VALLEY, Northwest Region . DEL NORTE, South Central Region . DEL NORTE, South Central Region . DELNORTE, South Central Region . DELVER METRO AREA, North Central Region . DENVER METRO AREA, North Central Region . DINOSAUR AREA, North Central Regio	20 20 24 22 17 .16 .6 .5 10 .6 .5 19 22 .9 .9 .9 .9 .9 .12 .11 .12 .11 .12 .12 .12 .12
Chimney Rock National Monument - see Pagosa Springs Area . Cimarron - see Montrose Area . Clark - see Steamboat Springs Area . Coaldale - see Royal Gorge Area . Colorado City - see Greenhorn Valley . Colorado National Monument - see Grand Junction . COLORADO SPRINGS METRO, South Central Region . Condeo City - see Denver Metro Area . Conifer - see Bailey/Pine Area . Conjer - see Bailey/Pine Area . Copper Mountain - see Summit County . Cortez - see Mesa Verde Area . Cotopaxi - see Royal Gorge Area . CrAIG, Northwest Region . CRESTED BUTTE, Southwest Region . CRESTED BUTTE, Southwest Region . CRYSTAL RIVER VALLEY, Northern . CRYSTAL RIVER VALLEY, Northers Region . CRYSTAL RIVER VALLEY, Northwest Region . DEL NORTE, South Central Region . DELTA, Northwest Region . DELTA, Northwest Region . DENVER METRO AREA, North Central Region . DIINO - see Summit County . DINOSAUR AREA, North Central Region . DINOSAUR AREA, Northwest Region . DINOSAUR AREA, NO	20 20 24 22 17 .16 .6 .5 19 22 .9 .9 .9 .9 .9 .9 .9 .9 .9 .12 .11 .12 .11 .12 .12 .12 .12
Chimney Rock National Monument - see Pagosa Springs Area . Cimarron - see Montrose Area . Clark - see Steamboat Springs Area . Coaldale - see Royal Gorge Area . Collbran - see Grand Mesa Area . Colorado City - see Greenhorn Valley . Colorado National Monument - see Grand Junction . COLORADO SPRINGS METRO, South Central Region . Conejos - see Antonito . Comerce City - see Denver Metro Area . Conjfer - see Bailey / Pine Area . Copper Mountain - see Summit County . Cotopaxi - see Royal Gorge Area . Cotopaxi - see Royal Gorge Area . CRAIG, Northwest Region . CREDE, Southwest Region . CREEDE, Southwest Region . CRESTED BUTTE, Southwest Region . CRISTED BUTTE, Southwest Region . CRISTED BUTTE, Southwest Region . CRYSTAL RIVER VALLEY, Northern . CRIPPLE CREEK, South Central Region . DEL NORTE, South Central Region . DEL NORTE, South Central Region . DENVER METRO AREA, North Central Region . DENVER MOUNTAIN AREA, North Central Region . DENVER METRO AREA, North Central Region . DENVER METRO AREA, North Central Region . DENVER METRO AREA, North Central Region . DENVER MOUNTAIN AREA, North Central Region . DINOSAUR AREA, Northwest Region . DINOSAUR AREA, Northwest Region . DINOSAUR AREA, Northwest Region . DINOSAUR AREA, Northwest Region . DINOSAUR AREA, Southwest Region . DINOSAUR AREA, Southwest Region . DINOSAUR AREA, Southwest Region . DINA - see Sites Park Area . DURANGO AREA, Southwest Region . DINA - see Sites Park Area . DURANGO AREA, Southwest Region .	20 20 24 22 17 .16 .8 10 .6 25 19 22 .9 .9 .9 .9 .12 .11 25 11 12 25 11 12 25 11 12 25 .12 .12 .12 .13 .14 .10 .10 .10 .10 .10 .10 .10 .10
Chimney Rock National Monument - see Pagosa Springs Area . Cimarron - see Montrose Area . Clark - see Steamboat Springs Area . Coaldale - see Royal Gorge Area . Colorado City - see Greenhorn Valley . Colorado National Monument - see Grand Junction . COLORADO SPRINGS METRO, South Central Region . Condeo City - see Denver Metro Area . Conifer - see Bailey/Pine Area . Conjer - see Bailey/Pine Area . Copper Mountain - see Summit County . Cortez - see Mesa Verde Area . Cotopaxi - see Royal Gorge Area . CrAIG, Northwest Region . CRESTED BUTTE, Southwest Region . CRESTED BUTTE, Southwest Region . CRYSTAL RIVER VALLEY, Northern . CRYSTAL RIVER VALLEY, Northers Region . CRYSTAL RIVER VALLEY, Northwest Region . DEL NORTE, South Central Region . DELTA, Northwest Region . DELTA, Northwest Region . DENVER METRO AREA, North Central Region . DIINO - see Summit County . DINOSAUR AREA, North Central Region . DINOSAUR AREA, Northwest Region . DINOSAUR AREA, NO	20 20 24 22 17 .16 .8 10 .6 25 19 22 .9 .9 .9 .9 .12 .11 25 11 12 25 11 12 25 11 12 25 .12 .12 .12 .13 .14 .10 .10 .10 .10 .10 .10 .10 .10
Chimney Rock National Monument - see Pagosa Springs Area . Cimarron - see Montrose Area . Clark - see Steamboat Springs Area . Coaldale - see Royal Gorge Area . Colorado City - see Greenhorn Valley . Colorado National Monument - see Grand Junction . COLORADO SPRINGS METRO, South Central Region . Concido City - see Denver Metro Area . Concido SPRINGS METRO, South Central Region . Commerce City - see Denver Metro Area . Conciger - see Bailey / Pine Area . Copper Mountain - see Summit County . Cortez - see Mesa Verde Area . Cotopaxi - see Royal Gorge Area . CRAUG, Northwest Region . CREEDE, Southwest Region . CRESTED BUTTE, Southwest Region . CRESTED BUTTE, Southwest Region . CRESTED BUTTE, Southwest Region . CRIPPLE CREEK, South Central Region . CRYSTAL RIVER VALLEY, Northwest Region . DEL NORTE, South Central Region . DEL NORTE, South Central Region . DEL NORTE, South Central Region . DENVER METRO AREA, North Central Region . DENVER METRO AREA, North Central Region . DENVER METRO AREA, North Central Region . DINOSAUR AREA, Northwest Region . DINOSAUR AREA, North Central Region . DINOSAUR AREA, Northwest Region . DINOSAUR AREA, Northwest Region . DINOSAUR AREA, Northwest Region . DINOSAUR AREA, Southwest Region . DINORO AREA, Southwest Region . DINORO AREA, Southwest Region . DURAKE - see Estes Park Area . DURAKE AREA REGION . DURAKE AREA REGION . DURAKE AREA REGION . DURAKE - see Vail Area .	20 20 24 22 17 .16 .8 10 .6 25 .9 .9 .9 .9 .9 .9 .12 .11 .25 .11 .25 .25 .25 .25 .25 .25 .25 .25
Chimney Rock National Monument - see Pagosa Springs Area . Clark - see Steamboat Springs Area . Coaldale - see Royal Gorge Area . Collbran - see Grand Mesa Area . Colorado City - see Greenhorn Valley . Colorado National Monument - see Grand Junction . COLORADO SPRINGS METRO, South Central Region . Comiger - see Bailey / Pine Area . Conejos - see Antonito . Conejos - see Antonito . Conejor - see Bailey / Pine Area . Cotper Mountain - see Summit County . Cortez - see Bailey / Pine Area . Cotpoaxi - see Royal Gorge Area . CRAUG Northwest Region . CRAWFORD, Southwest Region . CREEDE, Southwest Region . CRESTED BUTTE, Southwest Region . Crestone - see San Luis Valley: Northern . CRIPPLE CREEK, South Central Region . CRYSTAL RIVER VALLEY, Northwest Region . DEL NORTE, South Central Region . DEL NORTE, South Central Region . DEL NORTE, South Central Region . DENVER METRO AREA, North Central Region . DIIOn - see Summit County . DINOSAUR AREA, North Central Region . DIION - see Summit County . DINOSAUR AREA, North Central Region . DIION - see Summit County . DINOSAUR AREA, North West Region . DINOSAUR AREA, North West Region . DINOSAUR AREA, Northwest Region . DINOSAUR AREA, Southwest Region . DINOSAUR AREA . DURANGO AREA . Southwest Region . DINOSAUR	200 204 222 177 .166 .80 .6 .25 192 228 .99 .23 .99 .23 .99 .12 .101 1122 12 12 12 12 12 25 .6
Chimney Rock National Monument - see Pagosa Springs Area . Cimarron - see Montrose Area . Clark - see Steamboat Springs Area . Coaldale - see Royal Gorge Area . Colorado City - see Greenhorn Valley . Colorado National Monument - see Grand Junction . COLORADO SPRINGS METRO, South Central Region . Concido City - see Denver Metro Area . Concido SPRINGS METRO, South Central Region . Commerce City - see Denver Metro Area . Conciger - see Bailey / Pine Area . Copper Mountain - see Summit County . Cortez - see Mesa Verde Area . Cotopaxi - see Royal Gorge Area . CRAUG, Northwest Region . CREEDE, Southwest Region . CRESTED BUTTE, Southwest Region . CRESTED BUTTE, Southwest Region . CRESTED BUTTE, Southwest Region . CRIPPLE CREEK, South Central Region . CRYSTAL RIVER VALLEY, Northwest Region . DEL NORTE, South Central Region . DEL NORTE, South Central Region . DEL NORTE, South Central Region . DENVER METRO AREA, North Central Region . DENVER METRO AREA, North Central Region . DENVER METRO AREA, North Central Region . DINOSAUR AREA, Northwest Region . DINOSAUR AREA, North Central Region . DINOSAUR AREA, Northwest Region . DINOSAUR AREA, Northwest Region . DINOSAUR AREA, Northwest Region . DINOSAUR AREA, Southwest Region . DINORO AREA, Southwest Region . DINORO AREA, Southwest Region . DURAKE - see Estes Park Area . DURAKE AREA REGION . DURAKE AREA REGION . DURAKE AREA REGION . DURAKE - see Vail Area .	200 204 222 177 .166 .80 .6 .25 192 228 .99 .23 .99 .23 .99 .12 .101 1122 12 12 12 12 12 25 .6
Chimney Rock National Monument - see Pagosa Springs Area . Cimarron - see Montrose Area . Clark - see Steamboat Springs Area . Coaldale - see Royal Gorge Area . Colorado City - see Greenhorn Valley . Colorado National Monument - see Grand Junction . COLORADO SPRINGS METRO, South Central Region . Concido City - see Denver Metro Area . Concigos - see Antonito . Confer - see Bailey / Pine Area . Copper Mountain - see Summit County . Cortez - see Mesa Verde Area . Cotpaxi - see Royal Gorge Area . CRAUG, Northwest Region . CREEDE, Southwest Region . CREEDE, Southwest Region . CRESTED BUTTE, Southwest Region . CRESTED BUTTE, Southwest Region . CRESTED BUTTE, Southwest Region . CRYSTAL RIVER VALLEY, Northwest Region . CUCHARA VALLEY AREA, South Central Region . DEL NORTE, South Central Region . DEL NORTE, South Central Region . DENVER METRO AREA, North Central Region . DENVER METRO AREA, North Central Region . DINOSAUR AREA, Northwest Region . DINOSAUR AREA, Northwest Region . DINOSAUR AREA, Northwest Region . Dinosaur National Monument - see Dinosaur Area . Divide - see Pikes Peak West . DUARGO AREA, Southwest Region . DINOSAUR AREA, Southwest Region . DINOSAUR AREA, Southwest Region . Dinosaur National Monument - see Dinosaur Area . Divide - see Pikes Peak West . DUARES AREA, Southwest Region . Drake - see Ester Park Area . DUARAGO AREA, Southwest Region . Drake - see Saure Pikes Peak West . DUARAGO Springs - see Boulder. Eldorado Springs - see Boulder. Eleven Mile Reservoir - see Pikes Peak West . Eleven Mile Reservoir - see Pikes Peak West .	20 20 24 22 17 17 .16 .8 10 .6 .25 19 22 .9 9 .9 9 .9 9 .9 9 .9 9 12 .10 .11 22 .23 .9 9 .9 9 .9 9 .9 9 .12 .12 .12 .12 .12 .12 .12 .17 .16 .25 .23 .9 .9 .9 .12 .12 .12 .12 .12 .12 .12 .12 .12 .12
Chimney Rock National Monument - see Pagosa Springs Area . Clark - see Steamboat Springs Area . Coaldale - see Royal Gorge Area . Colorado City - see Greenhorn Valley . Colorado National Monument - see Grand Junction . COLORADO SPRINGS METRO, South Central Region . Condrado National Monument - see Grand Junction . COLORADO SPRINGS METRO, South Central Region . Commerce City - see Denver Metro Area . Conjos - see Antonito . Conjos - see Antonito . Copper Mountain - see Summit County . Cotrez - see Mesa Verde Area . Cotpaxi - see Royal Gorge Area . CrAIG, Northwest Region . CREMFORD, Southwest Region . CRESTED BUTTE, Southwest Region . CRESTED BUTTE, Southwest Region . CRESTED BUTTE, Southwest Region . CRYSTAL RIVER VALLEY, Northern . CRYSTAL RIVER VALLEY, Northwest Region . DEL NORTE, South Central Region . DEL NORTE, South Central Region . DELNORTE, South Central Region . DELVER METRO AREA, North Central Region . DELVER METRO AREA, North Central Region . DENVER METRO AREA, North Central Region . DINOSAUR AREA, Southwest Region . DINOSAUR AREA, Southwest Region . DINOSAUR AREA, Southwest Region . DINOSAUR AREA, Southwest Region . Drake - see Eikes Peak West . DOLORES AREA, Southwest Region . Drake - see Eikes Peak Mest . DUARAGO AREA, Southwest Region . Drake - see Eikes Peak Mest . DUARAGO AREA, Southwest Region . Drake - see Diver Mountain Area . Elven Mile Reservoir - see Pikes Peak West . Empire - see Denver Mountain Area .	20 20 24 22 17 17 .16 .8 10 .6 25 19 22 .9 9 .9 9 .9 9 .12 .11 22 11 22 .8 9 .9 9 .9 9 .12 .12 11 22 .23 .9 9 .9 9 .12 .12 .12 .12 .12 .12 .12 .12 .12 .12
Chimney Rock National Monument - see Pagosa Springs Area . Cimarron - see Montrose Area . Clark - see Steamboat Springs Area . Coaldale - see Royal Gorge Area . Collbran - see Grand Mesa Area . Colorado City - see Greenhorn Valley . Colorado National Monument - see Grand Junction . COLORADO SPRINGS METRO, South Central Region . Conejos - see Antonito . Comerce City - see Denver Metro Area . Conjfer - see Bailey/Pine Area . Coopper Mountain - see Summit County . Cotopaxi - see Royal Gorge Area . Cotopaxi - see Royal Gorge Area . CRAIG, Northwest Region . CREDE, Southwest Region . CREEDE, Southwest Region . CRESTED BUTTE, Southwest Region . CRESTED BUTTE, Southwest Region . CRYSTAL RIVER VALLEY, Northwest Region . CUCHARA VALLEY AREA, South Central Region . DEL NORTE, South Central Region . DEL NORTE, South Central Region . DENVER METRO AREA, North Central Region . DENVER METRO AREA, North Central Region . DENVER METRO AREA, North Central Region . DINOSAUR AREA, Northwest Region . DINOSAUR AREA, Southwest Region . DINOSAUR AREA, Northwest Region . DINOSAUR AREA, Southwest Regio	20 20 22 22 17 17 .16 .8 0 .6 25 19 22 9 9 23 9 9 23 9 9 23 9 9 23 9 9 12 9 12
Chimney Rock National Monument - see Pagosa Springs Area . Cimarron - see Montrose Area . Clark - see Steamboat Springs Area . Coaldale - see Royal Gorge Area . Collbran - see Grand Mesa Area . Colorado City - see Greenhorn Valley . Colorado National Monument - see Grand Junction . COLORADO SPRINGS METRO, South Central Region . Conejos - see Antonito . Comerce City - see Denver Metro Area . Conjfer - see Bailey/Pine Area . Coopper Mountain - see Summit County . Cotopaxi - see Royal Gorge Area . Cotopaxi - see Royal Gorge Area . CRAIG, Northwest Region . CREDE, Southwest Region . CREEDE, Southwest Region . CRESTED BUTTE, Southwest Region . CRESTED BUTTE, Southwest Region . CRYSTAL RIVER VALLEY, Northwest Region . CUCHARA VALLEY AREA, South Central Region . DEL NORTE, South Central Region . DEL NORTE, South Central Region . DENVER METRO AREA, North Central Region . DENVER METRO AREA, North Central Region . DENVER METRO AREA, North Central Region . DINOSAUR AREA, Northwest Region . DINOSAUR AREA, Southwest Region . DINOSAUR AREA, Northwest Region . DINOSAUR AREA, Southwest Regio	20 20 22 22 17 17 .16 .8 0 .6 25 19 22 9 9 23 9 9 23 9 9 23 9 9 23 9 9 12 9 12
Chimney Rock National Monument - see Pagosa Springs Area . Cimarron - see Montrose Area . Clark - see Steamboat Springs Area . Colldra - see Royal Gorge Area . Collbran - see Grand Mesa Area . Colorado City - see Greenhorn Valley . Colorado National Monument - see Grand Junction . COLORADO SPRINGS METRO, South Central Region . Comerce City - see Denver Metro Area . Conejos - see Antonito . Conifer - see Bailey / Pine Area . Copper Mountain - see Summit County . Cotopaxi - see Royal Gorge Area . Cotopaxi - see Royal Gorge Area . CRAIG, Northwest Region . CREDE, Southwest Region . CRESTED BUTTE, Southwest Region . CRESTED BUTTE, Southwest Region . CRISTED BUTTE, Southwest Region . CRISTED BUTTE, Southwest Region . CRISTED BUTTE, Southwest Region . CRISTED BUTTE, South Central Region . CRUMFOR VALLEY, Northwest Region . CUCHARA VALLEY AREA, South Central Region . DEL NORTE, South Central Region . DEL NORTE, South Central Region . DENVER METRO AREA, North Central Region . DENVER MOUNTAIN AREA, North Central Region . DINOSAUR AREA, North Central Region . DINOSAUR AREA, Northwest Region . DINOSAUR AREA, Northwest Region . DINOSAUR AREA, Northwest Region . DINOSAUR AREA, Southwest Region . DINA = see Stes Park Area . DURANGO AREA, Southwest Region . Eagle - see Vial Area . Eldorado Springs - see Bikes Peak West . Empire - see Denver Mountain Area . Englewood - see Denver Metro Area . ESTES PARK AREA, North Central Region . DINOSAUR AREA,	20 20 22 22 22 17 17 .16 .8 0 .6 25 19 22 .9 9 .9 9 .12 .10 11 25 .10 .25 .9 9 .9 9 .12 .10 11 22 12 21 22 23 9 9 .12 .10 12 21 22 21 22 22 23 .17 .16 .8 0 6 .25 .19 22 .29 .09 .12 .10 .10 .10 .10 .10 .10 .10 .10 .10 .10
Chimney Rock National Monument - see Pagosa Springs Area . Cimarron - see Montrose Area . Clark - see Steamboat Springs Area . Coaldale - see Royal Gorge Area . Collbran - see Grand Mesa Area . Colorado City - see Greenhorn Valley . Colorado National Monument - see Grand Junction . COLORADO SPRINGS METRO, South Central Region . Conejos - see Antonito . Comerce City - see Denver Metro Area . Conjfer - see Bailey/Pine Area . Coopper Mountain - see Summit County . Cotopaxi - see Royal Gorge Area . Cotopaxi - see Royal Gorge Area . CRAIG, Northwest Region . CREDE, Southwest Region . CREEDE, Southwest Region . CRESTED BUTTE, Southwest Region . CRESTED BUTTE, Southwest Region . CRYSTAL RIVER VALLEY, Northwest Region . CUCHARA VALLEY AREA, South Central Region . DEL NORTE, South Central Region . DEL NORTE, South Central Region . DENVER METRO AREA, North Central Region . DENVER METRO AREA, North Central Region . DENVER METRO AREA, North Central Region . DINOSAUR AREA, Northwest Region . DINOSAUR AREA, Southwest Region . DINOSAUR AREA, Northwest Region . DINOSAUR AREA, Southwest Regio	20 20 24 22 17 17 .16 .8 .9 .9 .9 .9 .9 .9 .12 .12 .12 .12 .12 .12 .12 .12

Falcon - see Colorado Springs Metro	
Florissant - see Pikes Peak West Florissant Fossil Beds National Monument -	22
see Pikes Peak West	22
FORT COLLINS, North Central Region	
Fort Garland - see Alamosa Area FORT MORGAN, Eastern Region	
Fountain - see Colorado Springs Metro	. 8
FOWLER, Eastern Region	
Franktown - see Denver Metro Area Fraser - see Winter Park	
Frisco - see Summit County	
Fruita - see Grand Junction	16
Garden of the Gods Recreation Area - see Colorado Springs Metro	0
see Pikes Peak Area	
Genoa - see Limon	
Georgetown - see Denver Mountain Area	
GLENWOOD SPRINGS, Northwest Region Golden - see Denver Mountain Area	
Granby - see Grand Lake Area	
GRAND JUNCTION, Northwest Region	
GRAND LAKE AREA, North Central Region	
GRAND MESA AREA, Northwest Region Grant - see Bailey/Pine Area	
Great Sand Dunes National Park - Alamosa Area.	
Greeley - See Loveland Area	
Green Mountain Falls - see Pikes Peak Area GREENHORN VALLEY. South Central Region	
GUNNISON AREA, Southwest Region	
GYPSUM, Northwest Region	
Hanging Lake National Natural Landmark - see Glenwood Springs	14
Hasty - see Lamar	
Haxtun - see Julesburg	
Hayden - see Steamboat Springs Area	
Hesperus - see Durango Area	
HOT SULPHUR SPRINGS, North Central Region	
Hotchkiss - see North Fork Valley	
Hovenweep National Monument -	
Hovenweep National Monument - see Dolores Area	12
Hovenweep National Monument -	12 19
Hovenweep National Monument - see Dolores Area	12 19 23 10
Hovenweep National Monument - see Dolores Area	12 19 23 10 11
Hovenweep National Monument - see Dolores Area	12 19 23 10 11 . 7
Hovenweep National Monument - see Dolores Area	12 19 23 10 11 . 7 17
Hovenweep National Monument - see Dolores Area	12 19 23 10 11 . 7 17 13 25
Hovenweep National Monument - see Dolores Area	12 19 23 10 11 . 7 17 13 25 18
Hovenweep National Monument - see Dolores Area	12 19 23 10 11 . 7 17 13 25 18 . 9
Hovenweep National Monument - see Dolores Area see Mesa Verde Area Howard - see Salida Area Hudson - see Denver Metro Area Idaho Springs - see Denver Mountain Area. Johnson Village - see Buena Vista Area JULESBURG, Eastern Region. Keenesburg - see Fort Morgan Keystone - see Summit County. KREMMLING, North Central Region La Veta - see Cuchara Valley Area Lafayette - see Boulder. LAKE CITY, Southwest Region.	12 19 23 10 11 . 7 17 13 25 18 . 9 . 6 18
Hovenweep National Monument - see Dolores Area see Mesa Verde Area Howard - see Salida Area Hudson - see Denver Metro Area Judaho Springs - see Denver Mountain Area. Johnson Village - see Buena Vista Area JULESBURG, Eastern Region. Keyestone - see Summit County. KREMMLING, North Central Region La Veta - see Cuchara Valley Area Lafayette - see Bulder. LAKE CITY, Southwest Region. Lake George - see Pikes Peak West.	12 19 23 10 11 . 7 17 13 25 18 . 9 . 6 18 22
Hovenweep National Monument - see Dolores Area see Mesa Verde Area. Howard - see Salida Area Hudson - see Denver Metro Area Idaho Springs - see Denver Mountain Area. Johnson Village - see Buena Vista Area JULESBURG, Eastern Region. Keenesburg - see Fort Morgan Keystone - see Summit County. KREMMLING, North Central Region La Veta - see Cuchara Valley Area Lafayette - see Boulder. LAKE CITY, Southwest Region. Lake George - see Pikes Peak West. Lake San Isabel - see Greenhorn Valley	12 19 23 10 11 . 7 17 13 25 18 . 9 . 6 18 22 17
Hovenweep National Monument - see Dolores Area see Mesa Verde Area Howard - see Salida Area Hudson - see Denver Metro Area Judaho Springs - see Denver Mountain Area. Johnson Village - see Buena Vista Area JULESBURG, Eastern Region. Keyestone - see Summit County. KREMMLING, North Central Region La Veta - see Cuchara Valley Area Lafayette - see Bulder. LAKE CITY, Southwest Region. Lake George - see Pikes Peak West.	12 19 23 10 11 . 7 17 13 25 18 . 9 . 6 18 22 17 18
Hovenweep National Monument - see Dolores Area see Mesa Verde Area Howard - see Salida Area Hudson - see Denver Metro Area Idaho Springs - see Denver Mountain Area. Johnson Village - see Buena Vista Area JULESBURG, Eastern Region. Keenesburg - see Fort Morgan Keystone - see Summit County. KREMMLING, North Central Region La Veta - see Cuchara Valley Area Lafayette - see Boulder. LAKE CITY, Southwest Region. Lake George - see Pikes Peak West. Lake San Isabel - see Greenhorn Valley LAMAR, Eastern Region LEADVILLE/TWIN LAKES AREA, North Central Region.	12 19 23 10 11 . 7 17 13 25 18 . 9 . 6 18 22 17 18 18 19
Hovenweep National Monument - see Dolores Area see Mesa Verde Area Howard - see Salida Area Hudson - see Denver Metro Area Jahos Dyrings - see Denver Mountain Area. Johnson Village - see Denver Mountain Area. J ULESBURG, Eastern Region. Keenesburg - see Fort Morgan Keystone - see Summit County. KREMMLING, North Central Region La Veta - see Cuchara Valley Area Lafayette - see Boulder. LAKE CITY, Southwest Region. Lake George - see Pikes Peak West. Lake San Isabel - see Greenhorn Valley LAMAR, Eastern Region LEADVILLE/TWIN LAKES AREA, North Central Region. LIMON, Eastern Region. Littleton - see Denver Metro Area.	12 19 23 10 11 . 7 17 13 25 18 . 9 . 6 18 22 17 18 18 19 10
Hovenweep National Monument - see Dolores Area see Mesa Verde Area Howard - see Salida Area Hudson - see Denver Metro Area Idaho Springs - see Denver Mountain Area. JULESBURG, Eastern Region. Keenesburg - see Fort Morgan Keystone - see Summit County. KREMMLING, North Central Region La Veta - see Cuchara Valley Area Lafayette - see Buider. LAKE CITY, Southwest Region. Lake George - see Pikes Peak West. Lake San Isabel - see Greenhorn Valley LAMAR, Eastern Region LEADVILLE/TWIN LAKES AREA, North Central Region. LIMON, Eastern Region. Littleton - see Denver Metro Area. Loma - see Grand Junction.	12 19 23 10 11 .7 17 13 25 18 .9 .6 18 22 17 18 22 17 18 19 10 16
Hovenweep National Monument - see Dolores Area see Mesa Verde Area. Howard - see Salida Area Hudson - see Denver Metro Area Idaho Springs - see Denver Mountain Area. Johnson Village - see Buena Vista Area. JULESBURG, Eastern Region. Keenesburg - see Fort Morgan Keystone - see Summit County. KREMMLING, North Central Region La Veta - see Cuchara Valley Area Lafayette - see Boulder. LAKE CITY, Southwest Region. Lake George - see Pikes Peak West. Lake San Isabel - see Greenhorn Valley LAMAR, Eastern Region LEADVILLE/TVINI LAKES AREA, North Central Region. Littleton - see Denver Metro Area. Loma - see Grand Junction. LONGMONT, North Central Region Louisville - see Boulder.	12 19 23 10 11 . 7 17 13 25 18 . 9 . 6 18 22 17 18 22 17 18 19 10 16 19 . 6
Hovenweep National Monument - see Dolores Area see Mesa Verde Area. Howard - see Salida Area Hudson - see Denver Metro Area Idaho Springs - see Denver Mountain Area JulesBURG, Eastern Region. Keenesburg - see Fort Morgan Keystone - see Summit County. KREMMLING, North Central Region La Veta - see Cuchara Valley Area Lafayette - see Boulder. LAKE CITY, Southwest Region. Lake George - see Pikes Peak West. Lake San Isabel - see Greenhorn Valley LAMAR, Eastern Region LEADVILLE/TWIN LAKES AREA, North Central Region. Littleton - see Denver Metro Area. Loma - see Grand Junction. LONGMONT, North Central Region. Louisville - see Boulder.	12 19 23 10 11 . 7 17 13 25 18 . 9 . 6 18 22 17 18 22 17 18 29 . 18 19 10 16 19 . 6 19
Hovenweep National Monument - see Dolores Area see Mesa Verde Area Howard - see Salida Area Hudson - see Denver Metro Area Idaho Springs - see Denver Mountain Area JulesBURG, Eastern Region. Keenesburg - see Fort Morgan Keystone - see Summit County. KREMMLING, North Central Region La Veta - see Cuchara Valley Area Lafayette - see Boulder. LAKE CITY, Southwest Region. Lake George - see Pikes Peak West. Lake San Isabel - see Greenhorn Valley LAMAR, Eastern Region LEADVILLE/TWIN LAKES AREA, North Central Region. Littleton - see Denver Metro Area. Loma - see Grand Junction. LONGMONT, North Central Region LOVELAND AREA, North Central Region. LOVELAND AREA, North Central Region. LYONS, Northwest Region.	12 19 23 10 11 25 18 22 17 18 22 17 18 19 10 16 19 19 19
Hovenweep National Monument - see Dolores Area see Mesa Verde Area. Howard - see Salida Area Hudson - see Denver Metro Area Idaho Springs - see Denver Mountain Area JulesBURG, Eastern Region. Keenesburg - see Fort Morgan Keystone - see Summit County. KREMMLING, North Central Region La Veta - see Cuchara Valley Area Lafayette - see Boulder. LAKE CITY, Southwest Region. Lake George - see Pikes Peak West. Lake San Isabel - see Greenhorn Valley LAMAR, Eastern Region LEADVILLE/TWIN LAKES AREA, North Central Region. Littleton - see Denver Metro Area. Loma - see Grand Junction. LONGMONT, North Central Region. Louisville - see Boulder.	12 19 23 10 11 25 18 22 17 18 22 17 18 19 10 16 19 19 19
Hovenweep National Monument - see Dolores Area see Mesa Verde Area Howard - see Salida Area Hudson - see Denver Metro Area Idaho Springs - see Denver Mountain Area. Johnson Village - see Denver Mountain Area. JULESBURG, Eastern Region. Keenesburg - see Fort Morgan Keystone - see Summit County. KREMMLING, North Central Region Lafayette - see Bulder. LAKE CITY, Southwest Region. Lake George - see Pikes Peak West. Lake San Isabel - see Greenhorn Valley LAMAR, Eastern Region Littleton - see Denver Metro Area Loma - see Grand Junction. LONGMONT, North Central Region Louisville - see Boulder. LOVELAND AREA, North Central Region Louisville - see Boulder. LYONS, Northwest Region. Mancos - see Mesa Verde Area Manitou Springs - see Pikes Peak Area Marble - see Custa River Valley.	12 19 23 10 11 .7 17 13 25 18 .9 .6 18 22 17 18 19 10 16 19 19 21 .9
Hovenweep National Monument - see Dolores Area see Mesa Verde Area Howard - see Salida Area Hudson - see Denver Metro Area Idaho Springs - see Denver Mountain Area. Julass Denver Metro Area JULESBURG, Eastern Region. Keenesburg - see Fort Morgan Keystone - see Summit County. KREMMLING, North Central Region Lafayette - see Guder. LAKE CITY, Southwest Region. Lake George - see Pikes Peak West. Lake San Isabel - see Greenhorn Valley LAMAR, Eastern Region. Littleton - see Denver Metro Area. Littleton - see Bounder. LONGMONT, North Central Region Louisville - see Boulder. LONGMONT, North Central Region Louisville - see Boulder. LOVELAND AREA, North Central Region Mancos - see Mesa Verde Area Manitou Springs - see Pikes Peak Area Marble - see Crystal River Valley. McPhee Reservoir - see Dolores Area	12 19 23 10 11 .7 17 13 25 18 .9 .6 18 22 17 18 29 .6 19 10 16 19 19 21 .9 21 .9 21 21 21
Hovenweep National Monument - see Dolores Area see Mesa Verde Area Howard - see Salida Area Hudson - see Denver Metro Area Idaho Springs - see Denver Mountain Area. JulesBURG, Eastern Region. Keenesburg - see Fort Morgan Keystone - see Summit County. KREMMLING, North Central Region La Veta - see Cuchara Valley Area Lafayette - see Boulder. LAKE CITY, Southwest Region. Lake George - see Pikes Peak West. Lake San Isabel - see Greenhorn Valley LAMAR, Eastern Region Littleton - see Denver Metro Area Littleton - see Grand Junction. LONGMONT, North Central Region Louisville - see Boulder. LOVELAND AREA, North Central Region Louisville - see Boulder. LOVELAND AREA, North Central Region Mancos - see Mesa Verde Area Manitou Springs - see Pikes Peak Area Marble - see Crystal River Valley. MCPhee Reservoir - see Dolores Area MEEKER, Northwest Region	12 19 23 10 11 .7 17 13 25 18 .9 .6 18 22 17 18 29 .6 19 10 16 19 21 .9 21 .9 21 21 21 21 21 21 21 21 21 25 21 21 25 21 21 25 21 21 25 21 21 25 21 21 21 25 21 21 21 21 21 21 21 21 21 21 21 21 21
Hovenweep National Monument - see Dolores Area see Mesa Verde Area Howard - see Salida Area Hudson - see Denver Metro Area Idaho Springs - see Denver Mountain Area. Julass Denver Metro Area JULESBURG, Eastern Region. Keenesburg - see Fort Morgan Keystone - see Summit County. KREMMLING, North Central Region Lafayette - see Guder. LAKE CITY, Southwest Region. Lake George - see Pikes Peak West. Lake San Isabel - see Greenhorn Valley LAMAR, Eastern Region. Littleton - see Denver Metro Area. Littleton - see Bounder. LONGMONT, North Central Region Louisville - see Boulder. LONGMONT, North Central Region Louisville - see Boulder. LOVELAND AREA, North Central Region Mancos - see Mesa Verde Area Manitou Springs - see Pikes Peak Area Marble - see Crystal River Valley. McPhee Reservoir - see Dolores Area	12 19 23 10 11 .7 17 25 18 22 17 18 .8 19 10 16 19 21 .9 .12 19 19 12 19 19
Hovenweep National Monument - see Dolores Area see Mesa Verde Area Howard - see Salida Area Hudson - see Denver Metro Area Judson - see Denver Metro Area JulesBURG, Eastern Region. Keenesburg - see Fort Morgan Keystone - see Summit County. KREMMLING, North Central Region Lafayette - see Buider. LAKE CITY, Southwest Region. Lake George - see Pikes Peak West. Lake San Isabel - see Greenhorn Valley LAMAR, Eastern Region. Littleton - see Denver Metro Area JUILESUILLE/TWIN LAKES AREA, North Central Region Louisville - see Boulder. LOVELAND AREA, North Central Region Lovisville - see Boulder. LOVELAND AREA, North Central Region Mancos - see Mesa Verde Area Manitou Springs - see Pikes Peak Area Manitou Springs - see Pikes Peak Area Mantou Springs - see Pikes Peak Area Marble - see Crystal River Valley. MCPhee Reservoir - see Dolores Area MeEKER, Northwest Region MESA VERDE AREA, Southwest Region. Mesa Verde National Park - see Mesa Verde Area Mintur - see Vail Area	12 19 23 10 11 25 18 22 17 18 22 17 18 22 17 18 22 17 18 22 17 18 19 10 16 19 21 2 19 21 2 19 21 22 17 18 22 2 17 18 22 10 11 25 18 22 21 21 21 21 21 21 21 21 22 21 21 21
Hovenweep National Monument - see Dolores Area see Mesa Verde Area Howard - see Salida Area Hudson - see Denver Metro Area Idaho Springs - see Denver Mountain Area. JULESBURG, Eastern Region. Keenesburg - see Fort Morgan Keystone - see Summit County. KREMMLING, North Central Region La Veta - see Cuchara Valley Area Lafayette - see Boulder. LAKE CITY, Southwest Region. Lake Gaorge - see Pikes Peak West. Lake San Isabel - see Greenhorn Valley LAMAR, Eastern Region. Littleton - see Donver Metro Area Littleton - see Bounder. LONGMONT, North Central Region Louisville - see Boulder. LONGMONT, North Central Region Louisville - see Boulder. LOVELAND AREA, North Central Region Louisville - see Boulder. LOVELAND AREA, North Central Region Mancos - see Mesa Verde Area Manitou Springs - see Pikes Peak Area Manitou Springs - see Pikes Peak Area Mantou Springs - see Pikes Peak Area Marble - see Crystal River Valley. McPhee Reservoir - see Dolores Area Mesa Verde National Park - see Mesa Verde Area Mintur - see Vail Area Mogote - see Antonito	12 19 23 10 11 .7 13 25 18 .9 .6 18 22 7 18 .22 17 18 .22 17 18 .22 17 18 .22 17 18 .22 17 18 .22 17 18 .22 17 18 .22 19 20 .25 .27 19 .25 .27 10 .25 .27 .27 .27 .25 .27 .27 .27 .27 .27 .27 .27 .27 .27 .27
Hovenweep National Monument - see Dolores Area see Mesa Verde Area Howard - see Salida Area Hudson - see Denver Metro Area Judson - see Denver Metro Area JulesBURG, Eastern Region. Keenesburg - see Fort Morgan Keystone - see Summit County. KREMMLING, North Central Region Lafayette - see Buider. LAKE CITY, Southwest Region. Lake George - see Pikes Peak West. Lake San Isabel - see Greenhorn Valley LAMAR, Eastern Region. Littleton - see Denver Metro Area JUILESUILLE/TWIN LAKES AREA, North Central Region Louisville - see Boulder. LOVELAND AREA, North Central Region Lovisville - see Boulder. LOVELAND AREA, North Central Region Mancos - see Mesa Verde Area Manitou Springs - see Pikes Peak Area Manitou Springs - see Pikes Peak Area Mantou Springs - see Pikes Peak Area Marble - see Crystal River Valley. MCPhee Reservoir - see Dolores Area MeEKER, Northwest Region MESA VERDE AREA, Southwest Region. Mesa Verde National Park - see Mesa Verde Area Mintur - see Vail Area	12 19 23 10 11 .7 13 25 18 .9 .6 18 22 7 18 22 7 18 19 10 16 19 21 .9 12 19 21 .9 12 19 21 .9 22 .6 .9 .9 .6 .9 .0 .0 .0 .0 .0 .0 .0 .0 .0 .0 .0 .0 .0
Hovenweep National Monument - see Dolores Area see Mesa Verde Area Howard - see Salida Area Hudson - see Denver Metro Area Idaho Springs - see Denver Mountain Area. Johnson Village - see Buena Vista Area JULESBURG, Eastern Region. Keenesburg - see Fort Morgan Keystone - see Summit County. KREMMLING, North Central Region La Veta - see Cuchara Valley Area Lafayette - see Boulder. LAKE CITY, Southwest Region. Like George - see Pikes Peak West. Lake San Isabel - see Greenhorn Valley LAMAR, Eastern Region Littleton - see Grand Junction. LONGMONT, North Central Region Louisville - see Boulder. LOVELAND AREA, North Central Region Louisville - see Boulder. LOVELAND AREA, North Central Region Mancos - see Mesa Verde Area Manitou Springs - see Pikes Peak Area Manitou Springs - see Dikes Peak Area Manitou Springs - see Dikes Peak Area Manitou Springs - see Dikes Peak Area Mintur - see Cirystal River Valley. McPhee Reservoir - see Dolores Area Minturn - see Vall Area Mongote - see Area Minton Monte Vista - see Del Norte MONTROSE AREA, Southwest Region. Monument - see Colorado Springs Metro.	12 19 23 10 11 .7 17 13 25 18 22 17 18 22 17 18 22 17 18 19 10 6 19 19 21 .9 21 25 .9 20 .6 .9 21 .9 .9 21 .9 21 .9 21 .9 21 .9 21 .9 21 .9 21 .9 21 .9 .9 .9 .9 .9 .9 .9 .9 .9 .9 .9 .9 .9
Hovenweep National Monument - see Dolores Area see Mesa Verde Area Howard - see Salida Area Hudson - see Denver Metro Area Jaho Springs - see Denver Mountain Area. Johnson Village - see Buena Vista Area JULESBURG, Eastern Region. Keenesburg - see Fort Morgan Keystone - see Summit County. KREMMLING, North Central Region La Veta - see Cuchara Valley Area Lafayette - see Boulder. LAKE CITY, Southwest Region. Lake George - see Pikes Peak West. Lake San Isabel - see Greenhorn Valley LAMAR, Eastern Region LEADVILLE/TWIN LAKES AREA, North Central Region. LIMON, Eastern Region LUNON, Eastern Region LONGMONT, North Central Region LUNON, Eastern Region LUNON, Eastern Region LUNON, Eastern Region LUNON, Eastern Region Mancos - see Grand Junction. LOVELAND AREA, North Central Region Mancos - see Mesa Verde Area Manitou Springs - see Pikes Peak Area Marbie - see Crystal River Valley. McPhee Reservoir - see Dolores Area Marbie - see Crystal River Valley. MEEKER, Northwest Region MEEKER, Northwest Region MESA VERDE AREA, Southwest Region. MESA VERDE AREA, Southwest Region. Mesa Verde National Park - see Mesa Verde Area Mintur - see Vail Area Mogute - see Antonito Montre Vista - see Del Norte MONTROSE AREA, Southwest Region. Monter Vista - see Del Norte Montumet - see Colorado Springs Metro Morrison - see Denver Mountain Area.	12 19 23 10 11 .7 17 13 25 18 22 17 18 22 17 18 22 17 18 22 17 18 22 17 18 22 17 18 22 17 18 22 17 18 22 17 18 22 17 18 22 10 11 7 18 22 10 11 25 18 22 10 11 25 18 22 10 11 25 18 22 17 18 22 19 21 2 19 21 2 19 21 2 19 22 19 21 2 2 19 21 2 2 19 22 19 2 19 2 2 19 2 2 19 2 2 2 19 2 2 2 19 2 2 2 19 2 19 2 2 19 2 2 2 19 2 2 2 19 2 19 2 2 2 19 2 2 2 19 2 2 2 19 2 19 2 2 19 2 2 19 2 2 2 19 2 2 2 19 2 2 2 19 2 2 2 19 2 2 2 2
Hovenweep National Monument - see Dolores Area see Mesa Verde Area Howard - see Salida Area Hudson - see Denver Metro Area Idaho Springs - see Denver Mountain Area. Johnson Village - see Buena Vista Area JULESBURG, Eastern Region. Keenesburg - see Fort Morgan Keystone - see Summit County. KREMMLING, North Central Region La Veta - see Cuchara Valley Area Lafayette - see Boulder. LAKE CITY, Southwest Region. Like George - see Pikes Peak West. Lake San Isabel - see Greenhorn Valley LAMAR, Eastern Region Littleton - see Grand Junction. LONGMONT, North Central Region Louisville - see Boulder. LOVELAND AREA, North Central Region Louisville - see Boulder. LOVELAND AREA, North Central Region Mancos - see Mesa Verde Area Manitou Springs - see Pikes Peak Area Manitou Springs - see Dikes Peak Area Manitou Springs - see Dikes Peak Area Manitou Springs - see Dikes Peak Area Mintur - see Cirystal River Valley. McPhee Reservoir - see Dolores Area Minturn - see Vall Area Mongote - see Area Minton Monte Vista - see Del Norte MONTROSE AREA, Southwest Region. Monument - see Colorado Springs Metro.	$\begin{array}{c} 12\\ 19\\ 23\\ 10\\ 11\\ .7\\ 17\\ 13\\ 25\\ 18\\ 22\\ 17\\ 18\\ 19\\ 10\\ 16\\ 19\\ 21\\ .9\\ 21\\ 19\\ 21\\ 9\\ 21\\ 19\\ 25\\ .6\\ 9\\ 20\\ .8\\ 11\\ .5\\ \end{array}$

NAVA IO LAKE Continued Doctor	~~
NAVAJO LAKE, Southwest Region	
NEDERLAND, North Central Region	
NEW MEXICO	
NORTH FORK VALLEY, Northwest Region	
North Park - see Walden	
NORWOOD AREA, Southwest Region	20
Nucla - see Naturita/Nucla Area	20
Oak Creek - see Yampa	26
Ohio City - see Gunnison Area	17
Orchard - see Fort Morgan	13
OURAY, Southwest Region	
PAGOSA SPRINGS AREA, Southwest Region	
Palisade - see Grand Junction	
Paonia - see North Fork Valley	
Parachute - see Rifle Area	
PARK COUNTY, North Central Region	
Parshall - see Hot Sulphur Springs	
Penrose - see Royal Gorge Area	
PIKES PEAK AREA, South Central Region	
Pikes Peak National Landmark - see Pikes Peak Area	
PIKES PEAK WEST, South Central Region	
Pine - see Bailey/Pine Area	. 6
Pitkin - see Gunnison Area	17
PLATORO, South Central Region	22
Poncha Springs - see Salida Area	23
POUDRE RIVER CANYON, North Central Region	. 22
PUEBLO, South Central Region	22
Pueblo West - see Pueblo	
Rangely - see Dinosaur Area	
Raymond - see Allenspark.	
RED FEATHER LAKES AREA, North Central Region	
Red Rocks Park National Historic Landmark -	~~
see Denver Mountain Area	11
Redstone - see Crystal River Valley	
Ridgway - see Ouray	
RIFLE AREA, Northwest Region.	
Rocky Mountain National Park	22
-	
East Entrance -	-
see Allenspark	
see Estes Park Area	12
West Entrance - see Grand Lake Area	16
West Entrance - see Grand Lake Area	16 22
West Entrance - see Grand Lake Area ROYAL GORGE AREA, South Central Region Rye - see Greenhorn Valley	16 22 17
West Entrance - see Grand Lake Area	16 22 17
West Entrance - see Grand Lake Area ROYAL GORGE AREA, South Central Region Rye - see Greenhorn Valley	16 22 17 23
West Entrance - see Grand Lake Area ROYAL GORGE AREA, South Central Region Rye - see Greenhorn Valley Saguache - see San Luis Valley: Northern	16 22 17 23 23
West Entrance - see Grand Lake Area ROYAL GORGE AREA, South Central Region Rye - see Greenhorn Valley Saguache - see San Luis Valley: Northern SALIDA AREA, South Central Region	16 22 17 23 23 17
West Entrance - see Grand Lake Area ROYAL GORGE AREA, South Central Region Rye - see Greenhorn Valley Saguache - see San Luis Valley: Northern SALIDA AREA, South Central Region San Isabel Area - see Greenhorn Valley.	16 22 17 23 23 17 .23
West Entrance - see Grand Lake Area	16 22 17 23 23 17 .23 .5
West Entrance - see Grand Lake Area ROYAL GORGE AREA, South Central Region Rye - see Greenhorn Valley. Saguache - see San Luis Valley: Northern SALIDA AREA, South Central Region San Isabel Area - see Greenhorn Valley. SAN LUIS VALLEY: NORTHERN, South Central Region . Sanford - see Alamosa Area. Shawnee - see Bailey/Pine Area	16 22 17 23 23 17 .23 .5 .6
West Entrance - see Grand Lake Area	16 22 17 23 23 17 .23 .5 .6 22
West Entrance - see Grand Lake Area ROYAL GORGE AREA, South Central Region Rye - see Greenhorn Valley Saguache - see San Luis Valley: Northern SALIDA AREA, South Central Region San Isabel Area - see Greenhorn Valley SAN LUIS VALLEY: NORTHERN, South Central Region. Sanford - see Alamosa Area Shawnee - see Bailey/Pine Area Silt - see Rifle Area Silverthorne - see Summit County	16 22 17 23 23 17 .23 .5 .6 22 25
West Entrance - see Grand Lake Area ROYAL GORGE AREA, South Central Region Rye - see Greenhorn Valley Saguache - see San Luis Valley: Northern SALIDA AREA, South Central Region San Isabel Area - see Greenhorn Valley SAN LUIS VALLEY: NORTHERN, South Central Region. Sanford - see Alamosa Area Shawnee - see Bailey/Pine Area Silt - see Rifle Area Silverthorne - see Summit County SILVERTON, Southwest Region	16 22 17 23 17 .23 .5 .6 22 25 24
West Entrance - see Grand Lake Area	16 22 17 23 23 17 .23 .5 .6 22 25 24 .6
West Entrance - see Grand Lake Area	16 22 17 23 23 17 .23 .5 .6 22 25 24 .6 24
West Entrance - see Grand Lake Area ROYAL GORGE AREA, South Central Region Rye - see Greenhorn Valley Saluda AREA, South Central Region SALIDA AREA, South Central Region San Isabel Area - see Greenhorn Valley SAN LUIS VALLEY: NORTHERN, South Central Region. Sanford - see Alamosa Area Shawnee - see Bailey/Pine Area Silverthorne - see Summit County SILVERTON, Southwest Region Snowmass Village - see Aspen/Snowmass Village SOUTH FORK, Southwest Region Spinney Mountain Reservoir - see Park County	16 22 17 23 23 17 .23 .5 .6 22 25 24 .6 24 21
West Entrance - see Grand Lake Area	16 22 17 23 23 17 .23 .5 .6 22 25 24 .6 24 21 24
West Entrance - see Grand Lake Area	16 22 17 23 23 17 .23 .5 .6 22 25 24 .6 24 21 24 24 24
West Entrance - see Grand Lake Area	16 22 17 23 23 17 .23 .5 .6 22 25 24 .6 24 21 24 24 24 24 24
West Entrance - see Grand Lake Area	16 22 17 23 23 17 .23 .5 .6 22 25 24 21 24 24 24 24 25
West Entrance - see Grand Lake Area	16 22 17 23 23 17 .23 .5 .6 22 25 24 .6 24 21 24 24 24 24 25 25 25
West Entrance - see Grand Lake Area	16 22 17 23 23 17 23 23 17 23 25 24 24 21 24 24 24 24 25 25 26
West Entrance - see Grand Lake Area ROYAL GORGE AREA, South Central Region Rye - see Greenhorn Valley Saluda AREA, South Central Region SALIDA AREA, South Central Region San Isabel Area - see Greenhorn Valley SAN LUIS VALLEY: NORTHERN, South Central Region. Sanford - see Alamosa Area Shawnee - see Bailey/Pine Area Silverthorne - see Summit County SILVERTON, Southwest Region Snowmass Village - see Aspen/Snowmass Village SOUTH FORK, Southwest Region Spinney Mountain Reservoir - see Park County STEAMBOAT SPRINGS AREA, Northwest Region STONEWALL, South Central Region SUMMIT COUNTY, North Central Region SWEETWATER, Northwest Region SWEETWATER, Northwest Region Tabernash - see Winter Park Taryall Reservoir - see Pikes Peak West	16 22 17 23 23 17 .23 .5 .6 22 25 24 .6 24 21 24 24 22 25 22 22 22 22 22 22 22 22 22 22 22
West Entrance - see Grand Lake Area	16 22 17 23 23 17 .23 .5 .6 22 25 24 .6 22 25 24 21 24 22 24 22 25 26 22 22 22
West Entrance - see Grand Lake Area. ROYAL GORGE AREA, South Central Region . Rye - see Greenhorn Valley . Saguache - see San Luis Valley: Northern. SALIDA AREA, South Central Region. San Isabel Area - see Greenhorn Valley. SAN LUIS VALLEY: NORTHERN, South Central Region. Sanford - see Alamosa Area. Shawnee - see Bailey/Pine Area . Sit - see Rifle Area . Silverthorne - see Summit County . SILVERTON, Southwest Region . Snowmass Village - see Aspen/Snowmass Village. SOUTH FORK, Southwest Region . Spinney Mountain Reservoir - see Park County . STEALMBOAT SPRINGS AREA, Northwest Region . STENLING, Eastern Region . STONEWALL, South Central Region . SUMMIT COUNTY, North Central Region. SWEETWATER, Northwest Region . Tabernash - see Winter Park. Taryall Reservoir - see Pikes Peak West. Texas Creek - see Royal Gorge Area . TRINIDAD, South Central Region.	16 22 17 23 23 17 23 23 5 6 22 25 24 6 22 25 24 24 24 24 24 25 26 22 22 22 22 22 22 22 22 22 22
West Entrance - see Grand Lake Area	16 22 17 23 23 17 .23 .5 .6 22 25 24 21 24 22 25 26 22 22 22 22 22 22 22 22 22 22 22 22
West Entrance - see Grand Lake Area. ROYAL GORGE AREA, South Central Region Rye - see Greenhorn Valley. Saguache - see San Luis Valley: Northern. SALIDA AREA, South Central Region . San Isabel Area - see Greenhorn Valley. SAN LUIS VALLEY: NORTHERN, South Central Region . Sanford - see Alamosa Area. Shawnee - see Bailey/Pine Area Silverthorne - see Summit County SILVERTON, Southwest Region . Snowmass Village - see Aspen/Snowmass Village. SOUTH FORK, Southwest Region . Spinney Mountain Reservoir - see Park County STEAMBOAT SPRINGS AREA, Northwest Region . STONEWALL, South Central Region . SUMMIT COUNTY, North Central Region . SWEETWATER, Northwest Region . SWEETWATER, Northwest Region . SWEETWATER, Northwest Region . SWEETWATER, Northwest Region . Tabernash - see Winter Park. Tarryall Reservoir - see Pike Speak West. Texas Creek - see Royal Gorge Area TRINIDAD, South Central Region . Twin Lakes - see Leadville/Twin Lakes Area U. S. Air Force Academy - see Colorado Springs Metro.	16 22 17 23 23 17 23 25 24 21 24 22 25 24 22 22 22 22 22 22 22 22 22 22 22 22
West Entrance - see Grand Lake Area	16 22 17 23 17 23 17 23 17 23 25 24 22 25 24 21 24 24 25 26 22 22 22 22 22 18 . 8 25
West Entrance - see Grand Lake Area	16 22 17 23 23 17 .23 .5 .6 22 25 24 .6 22 25 24 24 24 25 26 22 22 22 22 22 22 22 22 22 22 22 22
West Entrance - see Grand Lake Area	16 22 17 23 23 17 .23 23 27 24 22 25 24 24 22 25 24 24 24 22 25 22 22 22 22 22 22 22 22 22 22 22
West Entrance - see Grand Lake Area	16 22 17 23 23 17 .23 23 27 24 22 25 24 22 25 24 24 22 25 24 24 24 22 25 26 22 22 22 22 22 22 22 22 22 22 22 22
West Entrance - see Grand Lake Area	16 22 17 23 23 17 .23 23 27 24 22 25 24 22 25 24 24 22 25 24 24 24 22 25 26 22 22 22 22 22 22 22 22 22 22 22 22
West Entrance - see Grand Lake Area	16 22 17 23 23 17 23 23 17 23 25 24 22 24 24 24 25 26 22 22 22 22 18 8 25 26 22 22 22 22 22 22 22 22 22 22 22 22
West Entrance - see Grand Lake Area	$\begin{array}{c} 16\\ \textbf{22}\\ 17\\ 23\\ \textbf{23}\\ 17\\ \textbf{23}\\ \textbf{23}\\ 17\\ \textbf{23}\\ \textbf{23}\\ \textbf{17}\\ \textbf{23}\\ \textbf{23}\\ \textbf{24}\\ \textbf{24}\\ \textbf{24}\\ \textbf{24}\\ \textbf{24}\\ \textbf{24}\\ \textbf{24}\\ \textbf{25}\\ \textbf{22}\\ \textbf{22}\\ \textbf{26}\\ \textbf{12}\\ \textbf{26}\\ 2$
West Entrance - see Grand Lake Area	$\begin{array}{c} 16\\ \textbf{22}\\ 17\\ \textbf{23}\\ \textbf{23}\\ \textbf{17}\\ \textbf{23}\\ \textbf{23}\\ \textbf{17}\\ \textbf{23}\\ \textbf{23}\\ \textbf{17}\\ \textbf{23}\\ \textbf{24}\\ \textbf{24}\\ \textbf{24}\\ \textbf{24}\\ \textbf{24}\\ \textbf{25}\\ \textbf{26}\\ \textbf{222}\\ \textbf{28}\\ \textbf{18}\\ \textbf{8}\\ \textbf{25}\\ \textbf{26}\\ \textbf{24}\\ \textbf{24}\\ \textbf{25}\\ \textbf{26}\\ \textbf{222}\\ \textbf{26}\\ \textbf{26}\\ \textbf{24}\\ \textbf{24}\\ \textbf{25}\\ \textbf{26}\\ \textbf{222}\\ \textbf{26}\\ \textbf{26}\\ \textbf{224}\\ \textbf{26}\\ \textbf{26}$
West Entrance - see Grand Lake Area	$\begin{array}{c} 16\\ \textbf{22}\\ 17\\ 23\\ \textbf{23}\\ \textbf{17}\\ \textbf{23}\\ \textbf{23}\\ \textbf{17}\\ \textbf{23}\\ \textbf{23}\\ \textbf{17}\\ \textbf{23}\\ \textbf{23}\\ \textbf{24}\\ \textbf{24}\\ \textbf{24}\\ \textbf{25}\\ \textbf{26}\\ \textbf{222}\\ \textbf{225}\\ \textbf{26}\\ \textbf{225}\\ \textbf{26}\\ \textbf{25}\\ \textbf{26}\\ \textbf{26}\\ \textbf{212}\\ \textbf{25}\\ \textbf{26}\\ \textbf{26}\\ \textbf{212}\\ \textbf{26}\\ \textbf{26}\\ \textbf{212}\\ \textbf{26}\\ \textbf{26}\\ \textbf{212}\\ \textbf{26}\\ \textbf{26}\\ \textbf{212}\\ \textbf{26}\\ 2$
West Entrance - see Grand Lake Area	$\begin{array}{c} 16\\ \textbf{22}\\ 17\\ 23\\ \textbf{23}\\ \textbf{23}\\ \textbf{23}\\ \textbf{23}\\ \textbf{22}\\ \textbf{24}\\ \textbf{24}\\ \textbf{24}\\ \textbf{24}\\ \textbf{25}\\ \textbf{26}\\ \textbf{22}\\ \textbf{22}\\ \textbf{26}\\ \textbf{26}\\ \textbf{21}\\ \textbf{26}\\ \textbf{26}\\ \textbf{21}\\ \textbf{26}\\ \textbf{26}\\ \textbf{26}\\ \textbf{21}\\ \textbf{26}\\ 26$
West Entrance - see Grand Lake Area	$\begin{array}{c} 16\\ \textbf{22}\\ 17\\ 23\\ \textbf{23}\\ \textbf{23}\\ \textbf{23}\\ \textbf{23}\\ \textbf{22}\\ \textbf{24}\\ \textbf{24}\\ \textbf{24}\\ \textbf{24}\\ \textbf{25}\\ \textbf{26}\\ \textbf{22}\\ \textbf{22}\\ \textbf{26}\\ \textbf{26}\\ \textbf{21}\\ \textbf{26}\\ \textbf{26}\\ \textbf{21}\\ \textbf{26}\\ \textbf{26}\\ \textbf{26}\\ \textbf{21}\\ \textbf{26}\\ 26$
West Entrance - see Grand Lake Area	$\begin{array}{c} 16\\ \textbf{22}\\ 17\\ 2\textbf{3}\\ \textbf{23}\\ \textbf{17}\\ \textbf{23}\\ \textbf{23}\\ \textbf{17}\\ \textbf{23}\\ \textbf{225}\\ \textbf{24}\\ \textbf{24}\\ \textbf{24}\\ \textbf{25}\\ \textbf{26}\\ \textbf{225}\\ \textbf{26}\\ \textbf{225}\\ \textbf{26}\\ \textbf{26}\\ \textbf{210}\\ \textbf{26}\\ \textbf{26}\\ \textbf{13}\\ \textbf{26}\\ \end{array}$
West Entrance - see Grand Lake Area	$\begin{array}{c} 16\\ \textbf{22}\\ 17\\ 2\textbf{3}\\ \textbf{23}\\ \textbf{23}\\ \textbf{23}\\ \textbf{23}\\ \textbf{23}\\ \textbf{24}\\ \textbf{24}\\ \textbf{24}\\ \textbf{24}\\ \textbf{25}\\ \textbf{225}\\ \textbf{26}\\ \textbf{225}\\ \textbf{26}\\ \textbf{26}\\ \textbf{210}\\ \textbf{136}\\ \textbf{2521} \end{array}$
West Entrance - see Grand Lake Area	$\begin{array}{c} 16\\ \textbf{22}\\ 17\\ 2\textbf{3}\\ \textbf{23}\\ \textbf{23}\\ \textbf{23}\\ \textbf{23}\\ \textbf{23}\\ \textbf{24}\\ \textbf{24}\\ \textbf{24}\\ \textbf{24}\\ \textbf{25}\\ \textbf{225}\\ \textbf{26}\\ \textbf{225}\\ \textbf{26}\\ \textbf{26}\\ \textbf{210}\\ \textbf{136}\\ \textbf{2521} \end{array}$
West Entrance - see Grand Lake Area	$\begin{array}{c} 16\\ \textbf{22}\\ 17\\ 2\textbf{3}\\ \textbf{23}\\ \textbf{23}\\ \textbf{23}\\ \textbf{23}\\ \textbf{23}\\ \textbf{23}\\ \textbf{24}\\ \textbf{24}\\ \textbf{24}\\ \textbf{24}\\ \textbf{25}\\ \textbf{225}\\ \textbf{222}\\ \textbf{25}\\ \textbf{18}\\ \textbf{85}\\ \textbf{212}\\ \textbf{9}\\ \textbf{26}\\ \textbf{24}\\ \textbf{10}\\ \textbf{13}\\ \textbf{26}\\ \textbf{212}\\ \textbf{26}\\ \textbf{212}\\ \textbf{225}\\ \textbf{222}\\ \textbf{225}\\ \textbf{222}\\ \textbf{225}\\ \textbf{225}\\$

		Cabin/Cottage Vacation Home Condo & Suite Lodge	Ľ	Bed & Breakfast RV Park	•	Groups/Reunions Weddings/Elope Romance Pkgs † Family Friendly	۳٩	Pets Welcome Guest Horses Restaurant Swimming Pool	€3 # \$\$	Attraction By Water Rafting Hot Springs		Horse Rides ATV/UTVing Jeeping/4WD Fishing	* * * *	Hunting Golfing Winter Lodging Skiing/Boarding	 Cross-Country Skiin Snowshoeing Snowmobiling More Fun Stuff 	
_	NIGHTLY RATES Listed are for 2019 On-Season: Lodging rates are per rental unit: Camping rates are for 2 adults per site Ask about multi-night discounts Visit: www.TheCVD.com															



ALAMOSA AREA incl Fort Garland, Great Sand Dunes National Park, Mosca, Sanford — also see Antonito, Del Norte, San Luis Valley-Northern — South Central Region

COLORADO WELCOME CENTER AT ALAMOSA 610 State Ave, Alamosa CO 81101; 719-589-4840. www.TheCVD.com/welcomealamosa.

FORT GARLAND VISITOR CENTER 29477 Hwy 159, Ft Garland CO 81133. www.TheCVD.com/fortgarlandvistorcenter. 719-379-3512.

GREAT SAND DUNES LODGE AT NATIONAL PARK (=→ → → ⊕) Beautiful views of DUNES and Sangre De Cristo Mtns from your room or pvt patio. 2-queen beds or 1-king bed Rooms: hi-def sat TV, Heat, A/C. FREE WiFi. AMENITIES: refrig, microwave, pvt gas grills. Heated indoor pool. Full svc restaurant, gift shop, store. Explore San Luis Valley. TripAdvisor WINNER: "Certificate of Excellence 2012-18". 7900 Hwy 150 North, Mosca CO 81146. www.TheCVD.com/greatsandduneslodge. 719-378-2900. Lodging: Open 3/1-11/30, \$140-\$240, Off-season rates available.

GREAT SAND DUNES OASIS: CAMPGROUND, RV PARK, CABINS ☆ ▲. Camper cabins, motel rooms, tent sites, 20 RV sites 20/30/50 amp, Spectacular views at the entrance of Great Sand Dunes National Park Preserve. Restaurant, Store, Fuel. 5400 Hwy 150 N, Mosca CO 81146. www.TheCVD.com/greatsanddunesoasis. 719-378-2222. Lodging: Open 4/1-10/30, \$55-\$169. Camping Open 4/1-10/30. Tent \$25. RV \$38.

TWIN RIVERS CABINS AND RV PARK 🏠 📭 🚟 🖼 5mi W Cumbres & Toltec Railroad Depot in the village of Mogote. 719-376-5710. See our ad under Antonito.

UTE CREEK CAMPGROUND AND RV PARK St Long, level RV sites. WiFi. Hike. Less people! 071 5th Ave, Ft Garland CO 81133. www.TheCVD.com/ute-creek-camp. 719-379-3238. Camping Open All Year. Tent \$15-\$20. RV \$30-\$35.

WOODS & RIVER RV PARK ▲ ♠ Big Rigs EZ access along the Rio Grande River. 877-354-6922. See our ad under Del Norte. ALLENSPARK incl Raymond, Rocky Mountain National Park — also see Boulder, Estes Park Area, Lyons, Nederland — North Central Region

ALLENSPARK LODGE - CLASSIC MOUNTAIN B&B AND CABINS

★ ★ ▼ ↑ ★ ★ Nestled in small, quiet, village. Come unplug and unwind. Just BE! Comfortable rooms, warm hospitality, great room, rec room. Free Coffee. Hot family-style breakfast. Spacious sunroom for scrap-booking, retreats, meetings, receptions. Near Rocky Mountain National Park. Kids over 14 OK. NEW for 2019 Mountain Cabins! Bill and Juanita welcome you to their"Polished Rustic" B&Bin Allenspark Colorado 80510. www.TheCVD.com/allensparklodge. 303-747-2552. Lodging: Open All Year, \$110-\$155.

HIDEOUT CABINS - PET FRIENDLY - HOT TUBS 🏚 🖽 🚛 🗱 🏶

Privately located cabins off Hwy 7 near Estes Park and Lyons, in Allenspark and Raymond. Looking for peace, quiet and charm? This is it! Pet friendly. RIVER HIDEOUT is on the river and has a hot tub. Charming HONEYMOON HIDEOUT has a king bed, wood stove and campfire pit. ASPEN HIDEOUT is a real log cabin, sleeps 4-7 with a hot tub, and creek on 2 acres. Our cabins have TV with sat dish, phone, full kitchens. They have wood stoves for winter comfort and outdoor campfire pits for the fun of a marshmallow roast. Mail: 7684 Nikau Dr, Niwot CO 80503. www.TheCVD.com/riverhideout. 866-611-6114. Lodging: Open All Year.

MIDDLE FORK CABINS, RAYMOND ☆☆ 1918 log cabin & 1 cozy getaway cabin for 2 along the St. Vrain River on Raymond Store property. Amenities: frpl or woodstove, phone (cell svc unavailable), some w/TV, DVD player, full kitchen or microwave & mini-fridge, WiFi. 10mi to RMNP. www.TheCVD.com/stvraincabin. 720-934-8327. Lodging: Open All Year, \$60-\$200, Off-season rates available.

PINEBROOK VACATION RENTALS: MOUNTAIN VACATION

DESTINATIONS The Area On a budget or looking for luxury? Our homes sleep from 2 to 12. Cozy rustic cabins hidden in the pines to exquisite mountain homes. All of our homes border Rocky Mountain National Park. Enjoy hiking, horseback riding, fly-fishing, snowshoeing & cross-country skiing. Enjoy trips along The Peak to Peak Scenic Byway and Trail Ridge Road.www.TheCVD.com/pinebrookvacationrentals. Call for locations and Reservations toll free: 877-900-2325. Lodging: Open All Year, \$215-\$765.

SUNSHINE MOUNTAIN LODGE AND CABINS A B Personal service by owners! SMOKE FREE. Main Lodge and 6 Cabins. Outdoor hot tub. Vacations, getaways, family reunions, weddings. Mins to Rocky Mtn Nat'l Park. PETS OK. On Peak to Peak Scenic Byway: 18078 Hwy 7, Allenspark CO 80510. www.TheCVD.com/sunshinemtninn. 303-747-2840. Lodging: Open All Year, \$125-\$215, Off-season rates available.







CONEJOS COUNTY TOURISM -- VACATION DESTINATION! ► © Conejos County in the San Luis Valley in south central CO. Attractions: Cumbres & Toltec Scenic Railroad, Los Caminos Antiguos Scenic Byway, Colorado's Oldest Church, Jack Dempsey Museum, Great Sand Dunes National Park, Conejos River Gold Medal fishing, 4WD, photography, bird watching, Cumbres Pass snowmobiling. Year-round adventure awaits: family vacations, outdoor enthusiasts, sportsmen, heritage travelers. www.TheCVD.com/conejoscounty. Call for a brochure: 800-835-1098. See our ad.

VILLAGE OF CHAMA, NEW MEXICO ↔ Chama is a diverse valley region stretching from the Colorado border to the Tierra Amarilla Valley. FAMOUS FOR OUR: Art, culture, Historic Railroad Depot & Train Ride, outdoor recreation, and the best fly-fishing in New Mexico -- our Rio Chama. Funding provided by Village of Chama Lodgers Tax. www.TheCVD.com/chama505. 800-477-0149. See our ad page 2.

CONEJOS RIVER ANGLERS AND CABINS A PREMIER FLY-FISHING DESTINATION ☆ ☆ Fish our private section of the Conejos River with a professional guide or by yourself. 2-bedroom cabin with full kitchen, satellite TV, free WiFI, living room, private bath, outdoor space to relax. www.TheCVD.com/conejosriver. 719-376-5660. Lodging: Open 3/1-12/1, \$99.

CUMBRES AND TOLTEC SCENIC RAILROAD ► [©] Let's get steamy! America's Highest and Longest Narrow Gauge Railroad explores 64 miles of wild, scenic, rugged National Forest. Traveling along the Colorado/New Mexico border via tunnels and trestles. www.TheCVD.com/cumbrestoltecrr. Call for reservation: 888-CUMBRES (888-286-2737). Open 5/25-10/20.



MOGOTE MEADOW CABINS AND RV PARK 🏤 📭 🖍 🕯

5 miles W of Antonito. 7 acres: grass and trees. Modern cabins. 34 Spacious 30 & 50 amp full hookup sites. Beautiful! Relaxing! Rec Hall. CLOSE TO: Trout fishing and Cumbres-Toltec Narrow Gauge RR. SUMMER: Sunday Pancake Breakfast; Wednesday Potluck Dinners. Hosts: Mark & Sharon. 34127 State Hwy 17, Antonito CO 81120. www.TheCVD.com/mogotemeadow. 719-376-5774. Call for weekly and monthly rates. Lodging: Open 5/1-11/15, \$75-\$95. Camping Open 5/1-11/15. RV \$31-\$33. See our ad.

RIO CHAMA RV PARK A. 52mi West of Antonito on Hwy 17. Near Cumbres & Toltec Scenic Railroad Depot. 575-756-2303. See our listing under Chama, NM.



TWIN RIVERS CABINS AND RV PARK A. 5 miles W of Antonito, Cumbres & Toltec Railroad Depot in the village of Mogote. Small, medium, large mountain cabins: kitchens and bathrooms. WiFi. Shade trees for RVs, 39 full hookups. Tent camping meadow. Camp Store. Showers, laundry, pavilion. ON-SITE: fishing. Hunting units 80 & 81. We welcome horses, pets. Propane Station. 34044 Hwy 17, Antonito CO 81120. www.TheCVD.com/twinriverscabinsrvpark. 719-376-5710. Lodging: Open 4/1-11/15, \$35-\$115. Camping Open 4/1-11/15. Tent \$22. RV \$30-\$35. See our ad.

ASPEN/SNOWMASS VILLAGE incl Basalt — also see Crystal River Valley — Northwest Region

AVALANCHE RANCH: CABINS AND HOT SPRINGS A BY No-smoking. Pets Welcome. 970-963-2846. See our listing under Crystal River Valley.

TIMBERLINE CONDOMINIUMS SKI-IN/SKI-OUT VACATION RENTALS Control Con BAILEY/PINE AREA incl Conifer, Grant, Pine, Shawnee — also see Denver Metro Area, Denver Mountain Area, Park County — North Central Region

CONIFER AREA CHAMBER OF COMMERCE 25997 Conifer Rd, 2nd Floor, Conifer CO 80433; 303-838-5711. www.TheCVD.com/coniferchamber.

BAILEY LODGE ON THE SOUTH PLATTE RIVER ⊨≦ ★ Double queen suites with fireplaces. 5 star ranking. Outside of Bailey off 285. www.TheCVD.com/baileylodge. 303-838-2450. Lodging: Open All Year, \$119-\$169, Off-season rates available.

BEAR MOUNTAIN STABLES - PRIVATE GUIDED TRAIL RIDES & Guided horseback rides in mountain setting. Up to 6 riders. Bday, small events. 11778 Wonder Dr, Conifer CO 80433. www.TheCVD.com/bearmtnstables. 303-588-2551. Open All Year.

DEER CREEK CABIN - SECLUDED MOUNTAIN VACATION C C Fabulous views of Rocky Mtns near Bailey. Cozy log cabin: Rustic romantic ambiance: Log walls and knotty pine interior: Floor to ceiling windows: Huge wrap-around DECK WITH HOT TUB. Full kitchen, wood-burning stove, electric heat. Off Hwy 285; 90min from DIA. www.TheCVD.com/deercreekcabin. 214-912-1100. Lodging: Open All Year, \$140-\$175.

GLEN-ISLE RESORT LODGE AND CABINS ALONG THE PLATTE RIVER ↑ ★★★★ A National Historic Site, 45 miles SW of Denver. Rustic mountain cabins surrounded by Pike National Forest. Many of our cabins have kitchens and fireplaces; all have private baths, easy chairs, bedding and linen. Pets are welcome. Hike, fish, relax. Off US 285 near Bailey at an altitude of 7,750 feet. www.TheCVD.com/glen-isle-resort. Mary Ruth, owner, welcomes you: 303-816-0790. Lodging: Open All Year, \$120-\$300.

LOST CREEK GUEST RANCH - REUNION DESTINATION to Great for Military & family retreats, specializing in PTSD & TBI. 50 person lodge, commercial kitchen. 51934 S Hwy 285, Grant CO 80448. www.TheCVD.com/campdawn. 719-963-7528. Open All Year.

MOUNTAIN MEADOW MANOR The 270 degree mountain views from atop sunny wildflower meadow. Your 4BR Bailey vacation home has modern luxuries, large gourmet kitchen, 3 decks, fishing pond, your own aspen grove and starry skies. wilderness access. www.TheCVD.com/mountain-meadow-manor. Lodging: Open All Year, \$181-\$203.

RAINBOW TROUT RANCH AND CAMPGROUND ▲ ♣ ★★★ ▲ Experience Colorado's newest mountain campground and popular fishing spot, just off Hwy 285, at Shaffer's Crossing. Perfect for introducing kids to fishing and spending a relaxing afternoon with the family. NO FISHING LICENSE REQUIRED! 1-1/2 miles from Staunton State Park, one of Colorado's most beautiful natural forest and meadow recreational sites. LOC: 32234 Fish Pond Way, Pine CO 80470. www.TheCVD.com/rainbowtrout. 303-838-5025. Camping Open All Year. Tent \$25. RV \$37-\$47.

STAUNTON STATE PARK ▲ ≤ 25 tent sites, multi-use and hiker-only trails, fish, rock climb, bird watch. 303-816-0912. staunton.park@state.co.us. Camping Open All Year.

BOULDER incl Eldorado Springs, Lafayet	te, Louisville
— also see Allenspark, Longmont, Lyons, Ne	ederland
— North Central Region	

LAFAYETTE CHAMBER OF COMMERCE 1290 S Public Rd, Lafayette CO 80026. 303-666-9555. www.TheCVD.com/lafayettechamber.

LOUISVILLE CHAMBER OF COMMERCE 901 Main St, Louisville CO 80027; 303-666-5747. www.TheCVD.com/louisvillechamber.

THE BOULDER CONVENTION AND VISITORS BUREAU 2440 Pearl St, Boulder CO 80302. 303-442-1044. www.TheCVD.com/boulderchamber.

ALLENSPARK LODGE - CLASSIC MOUNTAIN B&B AND CABINS 쇼 A 프 또 해 소송 Along Peak-to-Peak Scenic Byway. 303-747-2552. See our listing under Allenspark.

ELDORADO CANYON STATE PARK Si ☺ DAY-USE ONLY PARK, rock-climbing, picnicking, multi-use trails. 303-494-3943. eldorado.park@state.co.us. Open All Year.

FAIR WINDS HOT AIR BALLOON FLIGHTS Derived Enjoy spectacular views of the majestic Rocky Mtns over Boulder, CO. All the extras included on every flight. All size groups accommodated. www.TheCVD.com/fairwindshotair. 303-939-9323.

HIGH COUNTRY TOURS: SNOWMOBILE TOURS, SNOW TUBING AND UNGUIDED RENTALS № 90-668-9945. See our ad under Summit County.

RV Sales, Services & Rentals

HELPFUL INFORMATION ON RV TYPES AND STYLES Conveniences range from the basics -- running water, cooking & bathroom facilities, and a power source (either electricity or liquid propane) to added comforts like air conditioning, entertainment systems and slide-out rooms. www.TheCVD.com/RVservices. See our ad on page 5.

COLORADO TEARDROP CAMPERS, LLC Designed for Colorado by a Colorado family! Campers are vacation and pocketbook friendly. Sleep within 4 walls, on a bed! Cook in your outdoor kitchen next to the campfire! Tow with your compact car! Sales and Show Room: 1750 55th Street, Unit B, Boulder CO 80301. www.TheCVD.com/teardrop-campers. 720-432-6817.

OUTDOORSY Peer-to-peer RV rentals. Outdoorsy makes the outdoors accessible. www.TheCVD.com/outdoorsy-rv-rentals. 877-723-7232. See our ad on page 27.



BUENA VISTA AREA incl Browns Canyon National Monument, Johnson Village, Nathrop

— also see Leadville/Twin Lakes Area, Park County, Salida Area
 — South Central Region

BUENA VISTA AREA CHAMBER OF COMMERCE 343 Hwy 24 S, Buena Vista CO 81211. www.TheCVD.com/buenavistachamber. 719-395-6612.

ALL SEASON ADVENTURES INC. - SNOWMOBILE & ATV RENTALS & TOURS & Guided/Unguided. 888-530-0651. See our ad under Salida Area.

ANTERO HOT SPRINGS CABINS - PRIVATE SOAKING POOLS ☆☆♡* Colorado's Legendary Relaxation Destination. Historic creekside cabins with a large, private soaking pool outside your door. Fed by natural hot spring water, rich in minerals, NO sulfur smell; the temperature is between 102-112 degrees Fahrenheit. ALL SEASON CABINS are fully equipped with kitchen and fireplace. Come relax, creekside in your own hand-shaped, private soaking pool. www.TheCVD.com/anterohotspringcabins. RESERVATIONS: 719-539-8204. Lodging: Open All Year, \$275-\$325.

BROWNS CANYON AERIAL ADVENTURE PARK © HARNESS THE CHALLENGE Colorado's First Aerial Adventure Course! 66 Aerial Elements * 4 Courses * Giant Swing * Zips * Vertical Challenge. Overlooking the Arkansas River at Browns Canyon National Monument. Package with Rafting and Hot Springs. Buena Vista, CO. 719-395-2158. www.TheCVD.com/adventurepark. Open 5/20-9/3. See our ad under Colorado Springs.



BV JEEPS AND ATVS as be Experience Colorado's backcountry! WE RENT Jeeps and 2 seat RZRs and 4 seat RZRs. Explore Collegiate Peak Mountains: discover ghost towns, see wildlife and Bumper to Bumper Traffic with a Mountain Goat. Half-day or full-day.www.TheCVD.com/atvmountainadventure. Call for reservations: 719-395-4418. Open 5/12-10/12. See our ad.

CABINS AT CHALK CREEK ☆ Modern Cabins: kitchens, baths. Near Mt Princeton Hot Springs. Within 1mi of 2 trout lakes. Hike, bike, raft, kayak, 4WD, fish, hunt. GROUPS: reunions, weddings. RENT WEEKLY Mem-Labor Day. 6mi 5 of Buena Vista. 8mi W on CR 162; 18721 CR 162, Nathrop CO 81236. www.TheCVD.com/chalkcreekcabins. 719-395-2366; 719-221-4972. Lodging: Open All Year, \$125-\$140.

COLORADO ADVENTURE RENTALS: ATVS, UTVS AND SNOWMOBILES & Experience off-road trails Rent and Ride: 970-641-3525. See our ad under Gunnison. COLORADO MOUNTAIN VACATIONS: VACATION HOME AND CABIN RENTALS A Nightly, weekly, monthly. Plan a weekend ski getaway, a summer retreat or a great vacation anytime! We have the locations to fit your style and budget! Happily we have pet friendly rentals! www.TheCVD.com/colorado-mountain-rentals. Call us for details at 800-539-0133. Lodging: Open All Year, \$200-\$750, Off-season rates available.



CONNIE'S MOUNTAIN ORCHID CABIN RENTAL ON BUNNY LANE かいのでは、Explore beautiful trails: Colorado and Continental Divide. Near Mount Princeton Hot Springs and Collegiate Peaks Scenic Byway. Horses and Pets are welcome: \$100 damage deposit. No smoking please. www.TheCVD.com/orchidmountaincabin. Reservations 719-395-8325. Lodging: Open All Year, \$60-\$140. See our ad.

LEADVILLE CO & SOUTHERN RAILROAD CO ******* Spectacular views and relaxing ride. 866-386-3936. See our ad under Leadville/Twin Lakes.

MOUNT PRINCETON HOT SPRINGS RESORT ⊨ 100% natural odorless! All our hot springs pools are included with your stay from check in to out day. www.TheCVD.com/mount-princeton-hot-springs. 888-395-7799. Lodging: Open All Year.



Top of the Rockies and Collegiate Peaks Scenic Byways combine for more than 100 miles of touring. 15 peaks higher than 14,000 feet grace the landscape while travelers enjoy activities along the marvelous Arkansas River.

Collegiate Peaks Scenic Byway - www.TheCVD.com/maps/collegiate.html Top of The Rockies Scenic Byway - www.TheCVD.com/maps/topoftherockies.html

Come adventure with us!

866-479-2617 NOAH'S ARK NOAHSARK.COM

RAFT • HIKE • AERIAL ADVENTURE PARK • ROCK CLIMB

NOAH'S ARK COLORADO RAFTING 🖱 👯

Colorado's #1 Raft Trip! Industry leader since 1983. Riverfront property. Extraordinary staff. Half and Full Day; and Overnight Trips thru Browns Canyon National Monument. PACKAGE TRIPS with Aerial Park, Hot Springs, Rock Climbing, and Horse Rides. In Buena Vista CO. www.TheCVD.com/noahsarkrafting. 719-395-2158. Open 5/1-8/20. See our ad.



Enjoy the Best Colorado Has To Offerl

Phone: 719-395-8481 • Toll Free: 800-954-8481 30430 North Highway 24 • Buena Vista, Colorado 81211

Big Rig Friendly • Grassy, Treed Sites • Cable TV • FREE WI-FI • R V Rentals

SNOWY PEAKS RV PARK 🛆 🗛 🕄 📽 👯

Stunning views. LARGE RV and Tent Sites with lawns, trees, fire rings. Cable TV, Free WiFi. BIG RIG Friendly. Family style private bathroom/ showers house, laundry, LPG. Clubhouse: Kitchen, Lg TV. Planned activities. Live music. Pets OK. Near hot springs, hiking, rafting, fishing, hunting, ATV/4WD trails. Along the Collegiate Peaks Scenic Byway, 1mi N of Buena Vista's only traffic light. 30430 Hwy 24, Buena Vista CO 81211. www.TheCVD.com/snowypeaks; 800-954-8481; 719-395-8481. Lodging: Open 5/1-10/1, \$72-\$165, Off-season rates available. Camping Open All Year. Tent \$32. RV \$36-\$52. See our ad.

TREEHOUSE HOT SPRINGS - A DREAM VACATION HOUSE * Elevated, octagon, fabulous views. 27-foot hot spring soak/swim pool! 5-BR, 5-Baths. Free WiFi! www.TheCVD.com/treehousehotsprings. 719-395-4474. Lodging: Open All Year.

TOPAZ LODGE - A FAMILY MOTEL Rumored to have been a brothel. In-room: coffee, Free WiFi, flat screen TV. www.TheCVD.com/topazlodge. 115 N Hwy 24, Buena Vista CO 81211. 719-395-2427. Lodging: Open All Year, \$84-\$144.

TWIN LAKES ROADHOUSE LODGE - ELEGANT COMFORT ☆ ☆ ☆ AAA rated lodging in the Twin Lakes Area. 719-486-9345. See our listing under Leadville.



WILDERNESS AWARE RAFTING **** Raft Browns Canyon National Monument. Highly rated on TripAdvisor. 800-462-7238. See our ad.

RV Sales, Services & Rentals

SNOWY PEAKS RV RENTALS AND RV STORAGE Travel trailer rentals. Explore Colorado's great outdoors on your own, or have us deliver. TRAVEL TRAILERS Sleep 4-6. Fully self-contained, full kitchens, complete bathroom w/shower, furnace, air conditioning. 30430 Hwy 24, Buena Vista CO 81211. www.TheCVD.com/snowypeaks. 800-954-8481; 719-395-8481.



BURLINGTON OLD TOWN MUSEUM ► Recreated turn-of-the-century prairie town; history, heritage. 22 historic buildings. Gold Panning, Wedding Chapel, Catering. Off I-70; 420 S 14th St, Burlington. www.TheCVD.com/burlingtonoldtown. Open All Year.



COLORADO SPRINGS - OLYMPIC CITY USA ★★★★★★★★ Explore and experience the great outdoors in Colorado Springs, Olympic City USA. Rafting, climbing, biking, fishing and many other outdoor activities are just minutes away from our vibrant and historical downtown. Learn more www.TheCVD.com/coloradospringscvb. Order a guide to plan your trip call 800-888-4748.

TRI-LAKES CHAMBER OF COMMERCE AND VISITOR CENTER 166 Second St, Monument CO 80132; 719-481-3282. www.TheCVD.com/trilakeschamber.

3B HISTORIC CABINS AND HORSEBACK RIDES A C Log cabins rentals. Horseback rides with wranglers on mtn trails. 18mi W of CO Springs in Woodland Park. www.TheCVD.com/3b-cabins. 719-687-8899. See our listing under Pikes Peak Area.

ALL SEASON ADVENTURES INC. - SNOWMOBILE & ATV RENTALS & TOURS & Guided/Unguided. 888-530-0651. See our ad under Salida Area.



BROWNS CANYON AERIAL ADVENTURE PARK Zip * Jump * Swing * Laugh * 66 Aerial Elements. Add Rafting Trips. 888-691-8531. See our ad.

CHEYENNE MOUNTAIN STATE PARK A, **C** Campsites, picnic, archery range. Trails: hike, bike. 719-576-2016. cheyenne.park@state.co.us. Camping Open All Year.

CLEAR CREEK RAFTING CO. ** A **** Experience Whitewater on the Arkansas River. FREE WETSUIT USE! 800-353-9901. See our ad under Royal Gorge Area.

COLORADO CHAUTAUQUA AT THE FOOT OF BOULDER'S FLATIRONS ☆★★★★ Concerts, activities, festivals. 303-952-1611. See our listing under Boulder.



COLORADO POWERSPORTS RENTALS AND SALES → ATVs, UTVs, Trailers. SERVING: Colorado Springs, Cascade, Deckers, Green Mountain Falls, Manitou Springs, Monument, Palmer Lake, Woodland Park. We have the equipment you need to explore our Backcountry! Rent your off-road toys in Colorado Springs: 1535 Paonia St, Colorado Springs. www.TheCVD.com/colorado-sport-rentals. 719-282-1255. See our ad.

COLORADO SPRINGS KOA - CAMP IN THE FOOTHILLS A First Large pull-thru, 30/50amp RV sites. Lots of cabins. Deluxe tent camping. Cafe: breakfast, dinner. SUMMER: ice cream socials, Friday movies, swimming pool, hot tub, Splash Park. FREE WiFi. CLOSE: Pikes Peak, Ft Carson, US Air Force Academy, Garden of Gods, Cave of the Winds, Cripple Creek, Royal Gorge Bridge. 8100 S Bandley Dr, Fountain CO 80817. www.TheCVD.com/koacoloradosprings. 719-382-7575; 800-KOA-8609. Lodging: Open All Year, \$60-\$136, Off-season rates available. Camping Open All Year. Tent \$47-\$56. RV \$56-\$74.

FOUNTAIN CREEK RV PARK AND CAMPER CABINS - OPEN ALL YEAR CARPER CABINS - OPEN ALL YEAR CARPENDER OF ALL YEAR CONVENIENCE STORE (Visa/MC): RV parts, LP CARPENDER OF ALL YEAR CONVENIENCE STORE (Visa/MC): RV parts, LP CARPENDER OF ALL YEAR CONVENIENCE STORE (Visa/MC): RV parts, LP CARPENDER OF ALL YEAR CARPENDER OF ALL

GOLDFIELD RV PARK AND CAMPER CABINS Camp in Old Colorado City's Historic District with park wide Cable TV and WiFi. Full hookup RV pull-thru sites. Air-conditioned Camper Cabins. Urban tent sites. Clean restrooms, coin laundry, and public dump facility. CAMP STORE: snacks, ice, RV supplies. LOCATION: West of I-25 at exit 141 on US 24, SE corner. 411 S 26th St, Colorado Springs CO 80904. www.TheCVD.com/goldfieldcamp. Call 888-471-0495. Lodging: Open All Year, \$37, Off-season rates available. Camping Open All Year. Tent \$25. RV \$32-\$43.

HOLDEN HOUSE 1902 BED & BREAKFAST INN ♥♥ Award Winning. View Pikes Peak. WiFi, tubs for 2, mini-refrig. Near historic Old Colorado City. 719-471-3980. www.TheCVD.com/holden-house-bed-breakfast. Lodging: Open All Year, \$165-\$195.

HOTEL ELEGANTE, RUSTLER'S COUNTRY CAFE AND INDOOR FUNZONE

⊨ the Area First-class hotel: Leisure Rooms: Free WiFi, Flat screen TV, Nintendo games, movies. Elegante Loft Suite: microwave, refrig, bath robes. Rustler's Country Cafe, FunZone, WPS Starbucks. In/outdoor pool. 2886 S Circle Dr, Colorado Springs CO 80906. www.TheCVD.com/elegante. 719-576-5900. Lodging: Open All Year.

LOST CREEK GUEST RANCH - REUNION DESTINATION th Military & family retreats, specializing PTSD & TBI. 719-963-7528. See our listing under Bailey/Pine.

PIKES PEAK RESORT 合 林木 S Near Woodland Park. Luxury lodging in a mountain wilderness setting. 888-687-9777. See our listing under Pikes Peak Area.

PLAY DIRTY ATV TOURS - MOUNTAIN TRAIL RIDING to In Texas Creek. 1-1/2 hrs from CO Spgs. 719-275-7373. See our ad under Royal Gorge Area.

PRORODEO HALL OF FAME AND MUSEUM OF THE AMERICAN COWBOY ► Everything Cowboy, Everyday! Colorful history and colorful legends of the Professional Rodeo Cowboys Association live on at the ProRodeo Hall of Fame, Museum, Wedding Venue. Summer 7 days a week; 9/1-4/30 Wday-Sunday. LOC: Off 1-25, 101 Pro Rodeo Dr in Colorado Springs. www.TheCVD.com/pro-rodeo. 719-528-4764. Open All Year.

ROCK LEDGE RANCH HISTORIC SITE [♠] Take a walk back in history. Experience frontier life first-hand: Native American and Farming. Daily Activities. SEASONAL EVENTS: 4th of July celebration, Labor Day 1880s baseball game, Harvest Festival in October, Holiday Evenings and afternoon Teas in December. www.TheCVD.com/rockledgemuseum. 719-578-6777. Open 6/3-9/7. See our ad.



ATV Guided Tours • www.RockhoundRentals.com

ROCKHOUND ATV TOURS GUIDED → [©] See Pike National Forest on a rugged ATV our GUIDED TOURS give you an exclusive look into the history along our backcountry trails. Your family will enjoy trails that fit your abilities! Loop Tours for the Best Sightseeing Single and Double Rider LOC: 8825 W Hwy 24, Cascade, CO 80809. www.TheCVD.com/rockhoundatvrentals. 719-684-2408. See our ad.

ROCKY MOUNTAIN CABINS ☆ In the Mountains! 2 CABINS: Kitchens, cable TV, DVD players, WiFi, outdoor hot tubs. 719-684-2521. See our listing under Pikes Peak.

ROYAL GORGE RAFTING, ZIP LINE TOURS, VACATION RENTALS, WHITE WATER BAR AND GRILL ## 719-275-7238. See listing under Royal Gorge Area.

TIMBER LODGE - RUSTIC LOG CABINS ☆ → Between Colorado Springs and Manitou Springs on 3-acres along Fountain Creek. Heated pool, playground, pavilion, tables, BBQ grills. www.TheCVD.com/timberlodge. Lodging: Open 5/16-9/30, \$77-\$179.

WESTERN MUSEUM OF MINING AND INDUSTRY ► Explore a unique handson museum: gold panning, guided tours, and working machines! 225 N Gate Blvd, C/S CO 80921. www.TheCVD.com/westernmuseum. 719-488-0880. Open All Year.

WILDERNESS AWARE RAFTING **** Raft Browns Canyon National Monument with top guides, PLUS horseback riding and zip lining. Highly rated on TripAdvisor. In Buena Vista, CO. 800-462-7238. See our ad under Buena Vista.

RV Sales, Services & Rentals

HELPFUL INFORMATION ON RV TYPES AND STYLES Conveniences range from the basics -- running water, cooking & bathroom facilities, and a power source (either electricity or liquid propane) to added comforts like air conditioning, entertainment systems and slide-out rooms. www.TheCVD.com/RVservices. See our ad on page 5.

OUTDOORSY Peer-to-peer RV rentals. Outdoorsy makes the outdoors accessible. www.TheCVD.com/outdoorsy-rv-rentals. 877-723-7232. See our ad on page 27.



PREMIER AUTO AND RV REPAIR, INC Family-Owned: honest and professional repairs and maintenance. QUALITY REPAIRS Motorhome, RV, auto, truck, trailer. A top provider of MOBILE REPAIR service for recreational vehicle. RV Consignments. From I-25, exit 139 onto Hwy 24 E toward Limon. 11145 E US Hwy 24, Falcon CO 80831. www.TheCVD.com/rv-repair. 24-Hour Roadside Assistance: 719-425-2284. See our ad.

RV RENTAL CONNECTION -- RENT RVS FROM PRIVATE OWNERS START YOUR NEXT ADVENTURE! We bring private RV owners and renters together. RV rentals, motorhome rentals, travel trailer rentals and camper rentals for vacations, special events or temporary housing needs. www.TheCVD.com/rv-rental-connection. Call today for helpful service: 844-796-6545.

TURBOS MOBILE RV REPAIR SERVICE Complete Service Comes to You -- Since 1999, Serving the greater Pikes Peak Area-Colorado Springs, Woodland Park, Denver, Parker, Monument. REPAIR: awnings, appliances, hydronic, satellites, electrical, slides, leveling, plumbing, trailer brakes, lighting. WARRANTY, INSURANCE WORK. NO engines or transmissions. www.TheCVD.com/turbosmobilerv. 719-487-9119; 866-351-6609.

CRAIG

— also see Steamboat Springs Area — Northwest Region

CRAIG CHAMBER OF COMMERCE AND MOFFAT COUNTY VISITOR CENTER 360 E Victory Way, Craig CO 81625; 800-864-4405. www.TheCVD.com/craigchamber.

MOFFAT COUNTY TOURISM ASSOCIATION 1111 W Victory Way #117, Craig CO 81625; 866-332-8436. www.TheCVD.com/moffattourism.

QUALITY INN AND SUITES WITH CASSIDY'S BAR AND GRILL For Family and Pet Friendly, Full Service Hotel in Craig. Indoor Pool. HUGE outdoor recreation opportunities. www.TheCVD.com/clarion-craig. 970-824-4000. Lodging: Open All Year.

CRAWFORD incl Black Canyon of the Gunnison National Park — also see Delta, Grand Mesa Area, North Fork Valley — Southwest Region

CRAWFORD AREA CHAMBER OF COMMERCE 392 Highway 92, Crawford CO 81415. www.TheCVD.com/crawford-county. 970-921-4000.

BID-U-WELL GUEST RANCH ■ ☆☆ 122 acres 2-bedroom guest house. FREE WiFi. 20min to Black Canyon of the Gunnison Nat'l Park. FARM-to-TABLE served in the main house. www.TheCVD.com/bid-u-well. 970-921-7070. Lodging: Open All Year.

CRAWFORD STATE PARK A. Campsites. Hiking. Water-Sports: fish, boat, swim beach, water-ski. 970-921-5721. crawford.park@state.co.us. Camping Open All Year.

PAONIA STATE PARK ▲ Near Ragged Wilderness Area: a nature lover's dream. Campsites. Fish. 970-921-5721. crawford.park@state.co.us. Camping Open 4/1-9/30.

CREEDE

- also see Lake City - Southwest Region

CREEDE-MINERAL COUNTY CHAMBER - HISTORIC MINING DISTRICT 904 S Main St, Creede; 719-658-2374. www.TheCVD.com/creedechamber.

COTTONWOOD COVE GUEST RANCH: CABINS, RV PARK, JEEPS, HORSE RIDES A the Brun South Fork and Creede. Horseback rides. Fish stocked river and ponds. 1,2,3-BR CABINS w/kitchens. Full hookup RV SITES. 100+ miles of 4WD roads. 13046 Hwy 149, Creede CO 81130. www.TheCVD.com/cottonwoodcovelodge. 719-658-2242. Lodging: Open 5/1-11/30, \$110-\$250. Camping: Open 5/1-11/30, RV \$34.

CREEDE UNDERGROUND MINING MUSEUM A miner's subterranean workplace, demonstrations, exhibits in shafts. Events Center, picnic area, gifts. North of Creede. www.TheCVD.com/creede-underground. 719-658-0811. Open All Year.



LAST CHANCE MINE: UNDERGROUND TOUR AND MUSEUM ► © 1891 Silver Campl Spend a day: mineral and rock hunting, geocaching (Latitude: 37.891874 Longitude: 106.942093), taking an underground tour. Museum and Custom jewelry in historic cabin. 3 meeting spaces, each with a restroom. 504 Last Chance Mine Rd, Creede CO 81130. www.TheCVD.com/creede-mine. 719-238-7959. Open 5/28-10/16. See our ad.

SOUTH FORK LODGE, CABINS AND RV PARK The ACTION Hot tub. Suzette and David Pohl: 719-873-5303. See our listing under South Fork.

SOWARD RANCH: COLORADO CATTLE RANCH - GUEST CABIN - FLY-FISHING ☆≦ Est 1932! Modern guest cabins. www.TheCVD.com/sowardranch. Reserve necessary: 719-658-2295. Lodging: Open 5/15-10/15, \$95-\$310.

SPORTSMAN OUTDOORS: FLY SHOP, FLY-FISHING TRIPS, SCENIC TOURS, GUIDED HIKES ක්රේලා Outdoor Adventure in San Juan Mountain! KNOWLEDGE: locations, logistics. Trailhead shuttles. Fly-fishing trips/classes, 4WD tours, guided hikes, snowshoe trips. 970-944-2526. See our listing under Lake City.

CRESTED BUTTE

— also see Gunnison — Southwest Region

CRESTED BUTTE/MT. CRESTED BUTTE CHAMBER OF COMMERCE 601 Elk Ave, Crested Butte CO 81224; 970-349-6438. www.TheCVD.com/crestedbuttechamber. ELEVATION HOTEL AND SPA: SKI IN, SKI OUT, FULL SERVICE

Image: Image



THREE RIVERS RESORT & OUTFITTING RAFT, FISH, KAYAK 合西。 早林 《云清云帝诗 拱冬 冬 888-761-3474. See our listing under Gunnison. See our ad.

CRIPPLE CREEK incl Victor

— also see Pikes Peak Area, Pikes Peak West — South Central Region

CRIPPLE CREEK HERITAGE/WELCOME CENTER 9283 S Hwy 67, Cripple Creek CO 80813; 719-689-3315. www.TheCVD.com/cripplecreekchamber.

CRIPPLE CREEK AND VICTOR NARROW GAUGE RAILROAD → Round-trips, rich history of a dynamic gold producing region! Rides start at 10am from our 1894 depot. www.TheCVD.com/cripple-creek-ngrr. 719-689-2640. Open 5/27-10/11.

LOST BURRO CAMPING AND LODGING ▲A. ♣★ SCENIC, COOL, QUIET NIGHTS. Beautiful, grassy mountain valley surrounded by pine and aspen trees. Large, well spaced RV and Tent Sites. Summer home and cabin: kitchens, 2 bedrooms, bathroom. Clean showers, fire rings, gold pan. 4 miles to historic Cripple Creek. 12 miles from Florissant Fossil Beds. Chantele & Bobby, welcome you. 4023 Teller CR 1, Cripple Creek C0 80813. www.TheCVD.com/lostburrocamp. 719-689-2345; 877-689-2345. Lodging: Open All Year, \$129-\$169. Camping Open All Year. Tent \$27. RV \$37.

CRYSTAL RIVER VALLEY incl Carbondale, Marble, Redstone — also see Aspen/Snowmass Village, Glenwood Springs, Grand Mesa Area — Northwest Region

CARBONDALE CHAMBER OF COMMERCE 520 S Third St #3, Carbondale CO 81623; 970-963-1890. www.TheCVD.com/carbondalechamber.

MARBLE CRYSTAL RIVER CHAMBER 620 W Park Street, Marble CO 81623. www.TheCVD.com/marblecrystalchamber.

AVALANCHE RANCH: CABINS AND HOT SPRINGS ALONG THE CRYSTAL RIVER ☆☆♡☆ On 36 acres. 13 tasteful Log Cabins: kitchens and woodstoves. 1 3-bedroom House. 4 cozy Shepherd Wagons. Stocked trout pond, barnyard, snowshoes, hiking trails. HOT SPRINGS POOLS ON-SITE! Pets welcome. Non-smoking. 12863 Hwy 133, Redstone CO 81623. www.TheCVD.com/avalancheranch. 970-963-2846. Lodging: Open All Year, \$85-\$465.

CRYSTAL RIVER JEEP TOURS কল Guided tours to historic Crystal City & Mill, the breathtaking views of the Lead King Basin loop, or the panorama of Sheep Mountain. In Marble CO. www.TheCVD.com/crystaltours. 970-963-1991. Open 5/24-11/30.

GATEWAY RV PARK - CARBONDALE RECREATION A State Boat ramp for float fishermen to Gold Medal Fishing Waters of the lower Roaring Fork River. RV sites, small group tent area, FREE WiFi, hot showers, fire rings, picnic table. Pet friendly! 640 CR 106, Carbondale CO 81623. www.TheCVD.com/gatewayrv. Camp Host Cell 970-379-8151; 970-510-1290. Camping Open 5/1-10/1. RV \$25-\$40.

CUCHARA VALLEY AREA incl La Veta — also see Stonewall, Walsenburg — South Central Region

LA VETA/CUCHARA CHAMBER OF COMMERCE 305 S Main St, La Veta CO 81055; 719-742-3676. www.TheCVD.com/lavetacucharachamber.

CIRCLE THE WAGONS RV PARK Tucked away in the beautiful town of La Veta, CO. 43 Full Hookup sites are level with packed gravel with 30-50 amp service. VINTAGE CAMPER RENTALS AT-SITE: Two remodeled one room campers. www.TheCVD.com/circle-the-wagons. 719-742-3233. Lodging: Open 5/1-10/31. RV \$40-\$47.

CUCHARA VACATION RENTALS C Spectacular Mountain Views, Riverfront Properties. Affordable cabins and condos; WiFi, Pet Friendly. Discounted weekly rates. www.TheCVD.com/cucharavacations. 719-742-3960. Lodging: Open 5/1-11/1, \$99-\$425.

DEL NORTE incl Monte Vista — also see Alamosa Area, South Fork — South Central Region

MONTE VISTA INFORMATION CENTER, CHAMBER OF COMMERCE 947 1st Ave, Monte Vista CO 81144; 719-852-2731. www.TheCVD.com/sanluisvalleyinfo.

RIO GRANDE COUNTY INFORMATION CENTER 580 Oak St, Del Norte CO 81132; 719-657-2847. www.TheCVD.com/delnortechamber.



WOODS & RIVER RV PARK ▲ ♠ This quiet and peaceful river park is the perfect location to create your own retreat. We have 36 new spacious, wooded river sites and new tenting area on the riverfront. Enjoy 22 wooded acres and a river that offers excellent trout fishing. BIG RIGS have EZ access, full hookups, pull-thru grassy sites, and WiFi. All utilities are included in the price. Clean remodeled restrooms, hot showers, and coin operated laundry. www.TheCVD.com/woodsriver. 719-588-3739; 719-657-4530. Camping Open All Year. Tent \$25. RV \$32-\$42. See our ad.

DELTA

— also see Crawford, Grand Mesa Area, North Fork Valley — Northwest Region

DELTA AREA CHAMBER OF COMMERCE 301 Main St, Delta CO 81416; 970-874-8616. www.TheCVD.com/deltachamber.

DELTA COUNTY TOURISM - VACATION DESTINATION ► ⓒ -- Cedaredge, Crawford, Delta, Eckert, Hotchkiss, Paonia. BE INSPIRED TO LINGER - Experience Delta County - Fresh Colorado: Farms, Festivals, Galleries, Gold Medal Fishing, Mountain Biking, Boating, Kayaking, Restaurants, Wineries. www.TheCVD.com/delta-county-events. For a Visitors Guide: 970-874-9532. See our ad on page 3.

SWEITZER LAKE STATE PARK S © DAY-USE PARK, picnicking, swimming, boating, wildlife viewing. 970-874-4258. sweitzer.park@state.co.us. Open All Year.

VALLEY SUNSET RV RANCH A. RV full hookup, sep tent area, cabins. WiFi, Cable. Fish, hunt, ski, hike, raft. 1675 Hwy 92, Delta. www.TheCVD.com/valleysunsetrv. 970-874-0200. Lodging: Open All Year, \$40. Camping Open All Year. Tent \$15. RV \$28.

Page 10 Denver Metro Area



- also see Bailey/Pine Area, Denver Mountain Area
- North Central Region

ARVADA VISITORS CENTER 7305 Grandview Ave, Arvada CO 80002; 720-898-3380. www.TheCVD.com/arvadachamber.

AURORA CHAMBER OF COMMERCE 14305 E Alameda Ave, Ste 300, Aurora CO 80012; 303-344-1500. www.TheCVD.com/aurorachamber.

CASTLE ROCK CHAMBER OF COMMERCE & VISITOR CENTER 420 Jerry St, Castle Rock CO 80104; 303-688-4597. www.TheCVD.com/castlerockchamber.

DISCOVER BRIGHTON 22 S 4th Ave - Ste 205, Brighton CO 80601; 303-655-9252. www.TheCVD.com/brightonchamber.

3B HISTORIC CABINS AND HORSEBACK RIDES At Log cabins rentals. Horseback rides with wranglers on mtn trails. 18mi W of CO Springs in Woodland Park. www.TheCVD.com/3b-cabins. 719-687-8899. See our listing under Pikes Peak Area.

A LIQUID DESCENT WHITEWATER RAFTING ## Relaxing float trip with scenery or extreme whitewater. 866-568-1369. See our ad under Summit County.



BARR LAKE STATE PARK S[©] DAY-USE ONLY PARK, bird watch, hike, horseback ride, boat 10-HP/non-motorized. 303-659-6005. barr.lake@state.co.us. Open All Year.

CASTLEWOOD CANYON STATE PARK to DAY-USE ONLY PARK: bird watching, hike, nature programs. 303-688-5242. castlewood.canyon@state.co.us. Open All Year.

CHATFIELD STATE PARK A. Reservoir, marina, 197 campsites, livery, hiking and biking trails. 303-791-7275; chatfield.park@state.co.us. Camping Open All Year.

CHERRY CREEK STATE PARK A. Reservoir, Marina, 133 Campsites, boat, fish, hike, livery. 303-690-1166. cherry.creek.park@state.co.us. Camping Open All Year.

CLEAR CREEK RAFTING CO. 🖄 🌲 👯

30 minutes from Denver in the mountains! TWO GREAT RIVERS and TWO CONVENIENT LOCATIONS! Experience our exciting, affordable, FUN whitewater trips. There is always something for everyone: beginners to advanced. FREE WETSUIT USE! FREE DIGITAL PHOTOS. Grp Discounts! LOC: 350 Whitewater Rd, Idaho Springs CO 80452. www.TheCVD.com/clearcreekrafting. Call 303-567-1000; 800-353-9901. See our ad under Royal Gorge Area.

CONFLUENCE KAYAKS: KAYAK, SKI, BIKE RENTALS *** © Kayaks to Skis to Stand-Up Paddle Boards, Cruiser Bikes & 18-speed Townie. 22301 7th St, Denver CO. www.TheCVD.com/kayakrents. 303-433-3676. Open All Year.

FAIR WINDS HOT AIR BALLOON FLIGHTS IS Enjoy spectacular views of the majestic Rocky Mountains. 303-939-9323. See our listing under Boulder.

FLYING SAUCER RV PARK . ★★★★★★★★★★★★★★★★★★★★★★ BIG RIGS, FREE WiFi, WINTER SITES! Along Bear Creek. RV SPACES: patios, shade, grass. Allowed: Air Conditioners, heaters. Phone hookups, RV Storage, Laundry. NO TENTS. RiverPoint at Sheridan is within walking distance and offers shopping at Costco, Target, and many restaurants. LOC: Junction of I-25/Hwy 285 (Hampden): go 4-1/2mi W on Hwy 285 to Federal exit. 2500 W Hampden, Englewood CO 80110. www.TheCVD.com/flyingsaucerrvpark. 303-789-1707. Camping Open All Year.

HIGH COUNTRY TOURS: SNOWMOBILE TOURS, SNOW TUBING AND UNGUIDED RENTALS *** 970-668-9945. See our ad under Summit County. LOST CREEK GUEST RANCH - REUNION DESTINATION ** Military & family retreats, specializing PTSD & TBI. 719-963-7528. See our listing under Bailey/Pine.

NOAH'S ARK COLORADO RAFTING Methodow Colorado's #1 Rafting Trip. Package Aerial Park, Hot Springs. 866-479-2617. See our ad under Buena Vista Area.

PEPPER POD CAMPGROUND: RV SITES AND CONVENIENCE STORE First Family Run. Pull-Thru Full Hookups. Family Friendly. In Hudson CO. www.TheCVD.com/pepperpodcg. 303-536-4763. Camping Open All Year. RV \$25-\$32.

PHOENIX GOLD MINE TOUR ► ③ GOLD FEVER working gold mine! 30 minutes west of Denver. 303-567-0422. See our ad under Denver Mountain Area.

PROSPECT RV PARK - WHEAT RIDGE ♠ Adj to open space: Lake fishing. hiking. Pull-thru full hookups. WiFi. 11600 W 44th Ave, Wheat Ridge CO 80033. www.TheCVD.com/prospectrvpark. 303-424-4414. Camping Open All Year. RV \$32-\$35.

ROXBOROUGH STATE PARK *© DAY-USE ONLY PARK, No pets. Hiking. History and geology programs. 303-973-3959. roxborough.park@state.co.us. Open All Year.

THE WILD ANIMAL SANCTUARY ► See lions, tigers and bears; running and playing. 30 miles east of Denver in Keenesburg. 303-536-0118. See our ad on page 3.

WILDERNESS AWARE RAFTING

Rafting through Browns Canyon National Monument. PLUS Zip Lines and Horseback Riding. Exciting 1/2 Day to 10 Day guided trips on 5 Colorado rivers. FREE Cont'l breakfast, dog kennel. Highly rated on TripAdvisor in Buena Vista. No previous experience required. 800-462-7238. Open 5/1-9/4. See our ad under Buena Vista Area.

RV Sales, Services & Rentals

HELPFUL INFORMATION ON RV TYPES AND STYLES Conveniences range from the basics -- running water, cooking & bathroom facilities, and a power source (either electricity or liquid propane) to added comforts like air conditioning, entertainment systems and slide-out rooms. www.TheCVD.com/RVservices. See our ad on page 5.



ALL STARS RV: SALES, SERVICE, PARTS, RENTALS Proud Member: Better Business Bureaul Always a "Can-Do" Attitude! Trust - Integrity - Knowledge - Know - How. New and Used RVs. Extended warranties, insurance claims, winterization. LOC: In south Denver off Santa Fe near jct C470/Hwy 85: 5989 Main St, Louviers CO 80131. www.TheCVD.com/allstarrv. 720-348-0404; Toll-Free 877-348-8284. See our ad.

B&B RV, INC. Family owned and operated RV dealer serving the Rocky Mountain Region specializing in RENTALS-SALES-SERVICE! Largest single-location RENTAL dealer in the nation. Best SALES deals on late-model RVs and specialize in specialty all-aluminum and light-weight trailers. Full SERVICE in our new 15,000 sqft facility. 8101 E 40th Ave, Denver CO 80207. www.TheCVD.com/bbrv. 303-322-6013.



COMPETITION RV - RV SERVICE AND REPAIR 60 + Years Combined Experience: pop-ups, diesel pushers, old or new. Electrical and appliance repairs. Roofs and awnings. Water and hail damages. Update, refurbish. NO JOB TO BIG OR TO SMALL, CERTIFIED to get the job done right. Insurance claims. 5800 Federal Blvd, Denver CO 80221. www.TheCVD.com/competition-rv-repair. 303-456-2699. See our ad.



HITCH CORNER INC, THE For all your RV, Trailer Hitch and Hitch Accessory needs in Littleton. 50 yrs of experience! Get the right product to take all your "toys" with you. Whether you have a small boat, Ig camping trailer or 5th wheel, we have what you need. Mon-Fri 8am-5pm; Sat 8am-12pm. 10677 W Centennial Rd-Ste 103, Littleton CO 80127; 303-904-1558. Second location at 1900 South Quince Street-Unit E, Denver CO 80231; 720-277-7782. www.TheCVD.com/hitchcorner. 1-877-664-4824. See our ad.

Travel Trailers \bullet Fifth Wheels \bullet Fold-Downs \bullet Truck Campers \bullet Class A,B & C Motorhomes



KETELSEN CAMPERS OF COLORADO Colorado's largest selling towable dealer since 1986. Huge inventory of travel trailers, fifth wheels, truck campers, toy haulers, folding trailers, motorhomes. We proudly partner with the most reputable manufacturers in the RV industry: Lance, K-Z, Viking, R-Pod, Thor Motor Coach. 9870 W 48th Ave, Wheat Ridge CO 80033, www.TheCVD.com/ketelsencampersales. 303-431-2211. See our ad.

LIVMOBIL - AIRSTREAM RENTALS Are you a road warrior, a festival junky, or an adventurous family looking for a vintage experience? YES! LIVMOBIL has the Airstream and tow vehicle that will create vacation memories worth scrapbooking! www.TheCVD.com/livmobil-airstream. PLAN TODAY Rent from US 303-668-4064.

OUTDOORSY Peer-to-peer RV rentals. Outdoorsy makes the outdoors accessible. www.TheCVD.com/outdoorsy-rv-rentals. 877-723-7232. See our ad on page 27.





www.TheCVD.com/baileylodge. 303-838-2450. See our listing under Bailey/Pine Area. **BAUER'S SPRUCE ISLAND CHALETS - STAY IN EVERGREEN** The Fully furnished vacation homes and cabins. 2 miles to Evergreen. Mention CVD \$AVE 50% stay 3wks +: 303-674-4757. Lodging: Open All Year, \$130-\$375, Off-season rates available.

CLEAR CREEK RAFTING CO. 🖄 🌲 👯

Experience the mountains! TWO GREAT RIVERS and TWO CONVENIENT LOCATIONS! 30 minutes from Denver, Clear Creek offers exciting, affordable, FUN whitewater trips something for everyone: beginners to advanced. FREE DIGITAL PHOTO with ALL RAFT TRIPS! Also join us on the world famous Arkansas River through the Royal Gorge and Bighorn Sheep Canyon. FREE WETSUIT USE! Group Discounts! LOC: 350 Whitewater Rd, Idaho Springs CO 80452. www.TheCVD.com/clearcreekrafting. 303-567-1000; 800-353-9901. Open 5/1-9/4. See our ad under Royal Gorge.

COLORADO BEAR CREEK CABINS IN EVERGREEN ☆☆☆☆ Hello mountain lovers and WiFi users! Comfortable rustic log cabins: wood-burning fireplaces, kitchens and private bathrooms in Evergreen, Colorado. Along Bear Creek River -- On-site fishing. www.TheCVD.com/co-bear-creek-cabins. 303-674-3442. Lodging: Open All Year, \$249-\$450, Off-season rates available.

COMFORT SUITES GOLDEN WEST AT EVERGREEN PARKWAY ⊨ ★★ ★ Luxurious suites nestled in Rocky Mtn pines w/breathtaking views of Cont'l Divide. Perfect for outdoor enthusiasts: fish, hike, horseback ride & raft. PACKAGES AVAILABLE: Ski & Stay, Romance, MJ's Dog Retreat. 29300 US Hwy 40, Evergreen CO 80439. www.TheCVD.com/evergreensuites. 303-526-2000. Lodging: Open All Year, \$119-\$200.



DEER CREEK CABIN ☆ ★ 🐨 Log cabin in mtns near Bailey, 45min SW Denver off Hwy 285. Outdoor hot tub. 214-912-1100. See our listing under Bailey Area.

EASTER SEALS COLORADO-ROCKY MOUNTAIN VILLAGE 合 沐水冬 Off-season lodging for small & lg grps. 40 miles W of Denver off I-70, exit 232. www.TheCVD.com/easterseals. 303-569-2333 ext 301. Lodging: Open 8/15-5/1, \$35-\$375.

ECHO LAKE LODGE - WILDLIFE WATCHING, RESTAURANT, GIFT SHOP [™]© STOP HERE - MT EVANS ROAD CONDITIONS! On CO Hwy 103 at Mt Evans Rd/Scenic Byway; an authentic log lodge welcoming visitors to the Mt Evans since 1926. Worth the stop see architectural work of art. Bar, restaurant (homemade pies). Watch hummingbirds feed. Shop: authentic Indian hand-made jewelry; CO, Mt Evans souvenirs. www.TheCVD.com/echolakelodge. 303-567-2138. Open 5/15-9/30. See our ad.

GOLDEN GATE CANYON STATE PARK A A PR 152 campsites! Trails: 35 miles to hike, bike, ride and snowshoe. Fishing. Scenic Vistas. 303-582-3707. dnr_goldengatepark@state.co.us. Lodging: Open All Year. Camping Open All Year.


HIGH COUNTRY STAMPEDE RODEO → July 6, 13, 20, 27; Aug 3, 10, 17, 2019. www.TheCVD.com/highcountyrodeo. 970-449-9040. See our listing under Winter Park. HIGH COUNTRY TOURS: SNOWMOBILE TOURS, SNOW TUBING AND UNGUIDED RENTALS 着 () + 2970-668-9945. See our ad under Summit County.



RANGELY AREA CHAMBER OF COMMERCE 209 E Main, Rangely CO 81648. 970-675-5290. www.TheCVD.com/rangelycc.

O.A.R.S. COLORADO RAFTING ## © Authorized concessionaire at Dinosaur National Monument. O.A.R.S. offers 1- to 5-day rafting trips on the Green and Yampa Rivers; Colorado's classic rivers. OUR JOURNEYS SET AN EASY PACE: hikes in river canyons, quiet beach camps, moderate whitewater. 221N 400E, Vernal UT 84078. www.TheCVD.com/oarsrafting. 800-346-6277. Open All Year. See our ad.

SILVER SAGE RV PARK A Full hookup, winterized RV sites 18mi to Dinosaur Nat'l Monument. Fish White River, Kenney Res. ATV trails, Rock-Crawl Pk. In Rangely. www.TheCVD.com/silversage-rv-park. 970-675-2259. Camping Open All Year. RV \$26.



DOLORES AREA incl Hovenweep National Monument, McPhee Reservoir — also see Mesa Verde Area, Naturita/Nucla Area, Norwood — Southwest Region

DOLORES CHAMBER OF COMMERCE 201 Railroad Ave, Dolores CO 81323; 970-882-4018. www.TheCVD.com/doloreschamber.

CIRCLE K GUEST RANCH CABINS AND OUTFITTERS 由动体 Summer vacations. Family reunions. Horseback ride. Fly-fishing trips. Fall big game hunts. In San Juan Nat'l Forest along Dolores River. Cabins w/kitchens. Motel rooms. 26mi NE of Dolores. www.TheCVD.com/circlekranch. Hunts 970-562-3808. Summer: 970-562-3826. Lodging: Open All Year, \$77-\$209. Camping Open 5/15-9/5. Tent \$27.

GREEN SNOW OASIS -- CABINS ALONG DOLORES RIVER ☆▲▲ Trout Fishing. www.TheCVD.com/riversedgecabins. 970-562-3829. Lodging: Open 5/1-11/15, \$80-\$120, Off-season rates available. Camping Open 5/1-11/15. Tent \$25.

GROUNDHOG LAKE RV PARK, CAMPGROUND AND CABINS ☆ ↔ Affordable Outdoor fun! Groundhog Lake is Southwest CO.A FAVORITE SPOT FOR LOCAL FISHERMAN. Lakeside tenting. Full hookup RV sites. Mountain cabins. Sustainable trophy hunting. Near Dolores. www.TheCVD.com/groundhoglake. 970-739-5533. Lodging: Open All Year, \$75-\$350. Camping Open 5/15-11/15. Tent \$20. RV \$27-\$40.

OUTPOST: MOTEL ROOMS, CABINS, RV PARK ☆ → Your 4-corners outpost in the cozy town of Dolores along the River: mountain cabins-kitchens, motel rooms-kitchenette, Long RV hookup sites. Minutes to McPhee Reservoir: boating and fishing. Day trip to Mesa Verde National Park. Fish Here! Gracious hospitality, family owned and operated! www.TheCVD.com/outpostcabinsrypark; 970-882-7271. Lodging: Open All Year, \$70-\$150, Off-season rates available. Camping Open 4/1-11/31. RV \$35.

SOPHIA RETREAT - DESTINATION WEDDING VENUE A Have a mountain wedding; lodging included. Between Durango and Telluride in Dolores. www.TheCVD.com/sophia-retreat. 970-882-4920. Open All Year.

- DURANGO AREA incl Bayfield, Hesperus, Vallecito Lake
 - also see Mesa Verde Area, Navajo Lake, Pagosa Springs, Silverton — Southwest Region

SANTA RITA PARK - VISITORS INFO CENTER 2700 Main Ave, Durango CO 81301; 800-463-8726. www.TheCVD.com/durangotourism.

BEAR PAW LODGE CABINS AND VACATION HOMES The WiFi. Near Vallecito Lake. 18011 CR 501, Bayfield CO 81122. www.TheCVD.com/bearpawlodge. 970-884-2508. Lodging: Open 5/1-10/31, \$110-\$240, Off-season rates available.

FIRESIDE CABINS ON THE SAN JUAN RIVER 合H LA 出版 中本 2013年後年 182 BR modern cabins. 970-264-9204. See our ad under Pagosa Springs Area.

HEALING WATERS RESORT AND SPA ☆ ➡ ♥ Hot springs soaking in our 100% mineral water Pools. 800-832-5523. See our listing under Pagosa Springs.

OLD HUNDRED GOLD MINE TOUR - HISTORIC FIRSTHAND EXPERIENCE

▶ [©] FREE gold panning! Guided tour into Galena Mountain. 5 miles E of Silverton. www.TheCVD.com/old100goldmine. 800-872-3009. See our ad under Silverton.



PINE RIVER LODGE - OVERLOOKING BEAUTIFUL VALLECITO LAKE

Cabins and Vacation Homes: kitchens, sleep 2-11, A/C, sat TV, some fireplaces. Indoor pool. Lg plygnd. Boat, fish, hike, horseback ride. Area Attractions: Mesa Verde Nat'l Park, Durango & Silverton Narrow Gauge RR, restaurants, raft, Indian bingo, gamble, Bar D Cowboy Show Chuckwagon. Enjoy snowmobiling and skiing (alpine, XC). 14443 CR 501, Bayfield CO 81122. www.TheCVD.com/pineriverlodge. 970-884-2563. Lodging: Open All Year, \$90-\$345, Off-season rates available. See our ad.

T BAR M OUTFITTERS LLC * The local leader in adventure: Fishing Trips and Wilderness Horseback Trips. Years of experience and a dedication to client satisfaction. Fly-Fish on lakes and high mountain streams for cutthroat, browns and rainbow trout; with good populations of northern pike and bass. Affordable and scenic horseback excursions. www.TheCVD.com/t-bar-m-outfitters. 970-739-9861. Open All Year.

UNITED CAMPGROUND OF DURANGO - A TRAIN ENTHUSIAST'S CAMPGROUND A C and and c and c and c and and and c and c and c and c and c and c

WESTERLY RV PARK 📭 5mi N of Durango. Full hookups, lots of trees, WiFi, laundry. Discounts next door at Trimble Spa & Hot Springs. Close to hiking, mtn biking, skiing, hunting, fishing, golf, river rafting, dining. 6440 CR 203, Durango, CO 81301. www.TheCVD.com/westerlyrv. 970-247-1275. Camping Open All Year. RV \$38-\$47.

RV Sales, Services & Rentals

HELPFUL INFORMATION ON RV TYPES AND STYLES Conveniences range from the basics -- running water, cooking & bathroom facilities, and a power source (either electricity or liquid propane) to added comforts like air conditioning, entertainment systems and slide-out rooms. www.TheCVD.com/RVservices. See our ad on page 5.

OUTDOORSY Peer-to-peer RV rentals. Outdoorsy makes the outdoors accessible. www.TheCVD.com/outdoorsy-rv-rentals. 877-723-7232. See our ad on page 27.

ESTES PARK AREA incl Drake, Rocky Mountain National Park — also see Allenspark, Loveland, Lyons — North Central Region

ALLENSPARKLODGE-CLASSIC MOUNTAIN B&BAND CABINS 合 曲 空 学 動於 参述 Along Peak-to-Peak Scenic Byway. 303-747-2552. See our listing under Allenspark.

ANNIE'S MOUNTAIN RETREAT AND GUEST HOUSE ☆♥☆☆ Romantic hide-away just 5 minutes from Estes Park. Each cabin has a private outdoor hot tub, spa tub, fireplace, A/C, TV w/Football Ticket access, DVD/CD player, free WiFi. 3 cabins are along the Big Thompson River. Walk to Rocky Mountain National Park from our in-town Guest House. 2462 Big Thompson Canyon, Drake CO 80515. www.TheCVD.com/anniesmtnretreat. 833-686-5683; 970-577-9380. Lodging: Open All Year, \$165-\$229, Off-season rates available.

ASPEN WINDS ON FALL RIVER - VACATION SUITES ☆☆ ★ 1&2 bedroom suites and in-room spa suites w/private deck or balcony overlooking Fall River with mountain view. SUITES HAVE: a gas fireplace, kitchen or kitchenettes (microwave, no-stove), king or queen beds, LCD Flat screen Cable TV, free NetFlix movies, music channels, Blu-Ray DVD player, gas grills. PACKAGES: Special occasion & Snowshoe. No pets. Non-smoke rooms. 1051 Fall River Ct, Estes Park CO 80517. www.TheCVD.com/aspenwinds. 800-399-6010; 970-586-6010. Lodging: Open All Year, \$127-\$267, Off-season rates available.

BEAR PAW CABIN AND WAGGIN TAILS RANCH ☆☆ CLEAN!! DOGGIE FRIENDLY! Awesome homes in great locations! Yards, flowers, BBQ, patios, parking. Full kitchens, quality linens, fireplaces, WiFi, TV, W/D. BEAR PAW: cute, cozy Bear décor, stroll to RMNP, lawn, woods, privacy. Waggin Tails Ranch: 3 delightful cabins, with mountain views & charm. Easy walk to Thompson River & Estes Village. 1-16 guests EXCELLENT VALUE! www.TheCVD.com/bear-paw-cabins. Call or text Kim at 303-562-5816 or Office 303-442-4036. Lodging: Open All Year, \$128-\$428, Off-season rates available.

BLACKHAWK CABINS - REAL LOG CABINS IN ESTES PARK ☆☆≦ Woodburning fireplaces, lofts, pine interiors, kitchens, cable TV, FREE WiFi. Relax in the central outdoor hot tub overlooking the river. Picnic area with BBQ grill. 5min to RMNP. NO daily maid service or pets. On Fall River Rd. www.TheCVD.com/blackhawk-cabins. 970-586-6100. Lodging: Open All Year, \$95-\$245, Off-season rates available.

BLUE DOOR INN - STEP BEYOND ORDINARY 🛏 👬 🚈 🏶

COMPLETELY RENOVATED IN 2017: Outdoor swimming pool, year round hot tub, picnic area with 3 BBQ Grills, Keurig Coffee Machines, real half & half, refrigerator, microwave, A/C, High Definition Flat Screen TVs. FREE continental breakfast with home-made bread! Live entertainment and nightly campfires (in season), extensive FREE DVD library! www.TheCVD.com/blue-door-inn. Call us to save time and to get the best rates. We book up early every year: 970-586-4421. Lodging: Open All Year, \$79-\$219, Off-season rates available.

COLORADO CHAUTAUQUA AT THE FOOT OF BOULDER'S FLATIRONS ☆ ☆☆ よ © Concerts, activities, festivals. 303-952-1611. See our listing under Boulder.

ESTES PARK ATV RENTALS Revision of Your adventure starts with us. Our unguided excursions take you through the backcountry on a Kawasaki Teryx (1, 2, 3 or 4 person). A worry-free ride. Many Trails -- You chose. Explore "The Jet Plane Crash", Rocky Mountain Nat'l Park or Pole Hill. LOC: 222 E Elkhorn Ave, Estes Park CO 80517. www.TheCVD.com/estes-park-atv. 970-577-7400. Open All Year. See our ad.

ESTES PARK CENTER® - YMCA OF THE ROCKIES ☆☆☆ Bordering Rocky Mountain Nat'l Park. AFFORDABLE. Meals and activities for everyone! Friendly staff. www.TheCVD.com/ymcaestespark. 888-613-9622. Lodging: Open All Year, \$84-\$489.



888-686-3393. Lodging: Open All Year, \$279-\$330, Off-season rates available. **HIDEOUT CABINS ☆☆** % Off Hwy 7 btwn Estes Park & Lyons. Pet friendly. www.TheCVD.com/riverhideout; 866-611-6114. See our listing under Allenspark.



LAZY R COTTAGES NEAR ROCKY MOUNTAIN NATIONAL PARK

MACHIN'S COTTAGES IN THE PINES INSIDE ROCKY MOUNTAIN

NATIONAL PARK The third Deluxe, beautiful, clean cottages: full kitchens, fireplaces, large windows, cable TV, WiFi hotspots. Patios with furniture, BBQ grills. Children's playground. Small pets welcome. Min stay 3 nights. Estes Park CO 80517. www.TheCVD.com/machinscottages. 970-586-4276. Lodging: Open 5/20-10/1, \$127-\$252. See our ad on page 3.

MIDDLE FORK CABINS, RAYMOND ☆☆☆ 1918 log cabin and 2 cozy getaway cabins for 2. 720-934-8315. See our listing under Allenspark.

MISTY MOUNTAIN LODGE - VACATION CABIN RETREAT The High State Stream Stre

NATIONAL PARK GATEWAY STABLES AND COWPOKE CORNER CORRAL ☆ ☺ 45 YRS OF EXPERIENCE! Scenic trails: Rocky Mountain Nat'l Pk & Roosevelt Nat'l Forest. www.TheCVD.com/nationalparkhorserides. 970-586-5890. Open 5/1-10/1.

PINEBROOK VACATION RENTALS THE Cozy rustic cabins to exquisite mountain homes. Toll Free: 877-900-2325. See our listing under Allenspark.



NTURES Side-by-Side ATV Tours • www.ShopRMA.com

ROCKY MOUNTAIN ADVENTURES: RAFTING, KAYAKING, FISHING,

ATVING TOURS Main Adventures await! Have a fun filled family vacation. Our headquarters is a full-service paddle shop. Rafting gear provided, guides, shuttle. RAFT TRIPS: Cache la Poudre River from Ft Collins, Clear Creek 30min from Denver and Upper CO River from Kremmling. FROM WINTER PARK Side-By-Side ATV Tours, Off-Roading the Continental Divide. HQ 1117 N Hwy 287, Ft Collins CO 80524. www.TheCVD.com/rockymountainadventures. 800-858-6808; 970-493-4005. Open All Year. See our ad.



ROCKY MOUNTAIN RESORTS -- SEVEN BEAUTIFUL LOCATIONS

IN ESTES PARK ☆ A A We meet your needs and dreams -- budget to luxury. 1- to 4-bedroom cabins, condos and vacation homes all near Rocky Mountain National Park. Choose from resorts with heated pools (seasonal), hot tubs, full kitchens, fireplaces, Free WiFi. Some Dog-Friendly. 2760 Fall River Rd, Estes Park CO 80517. Save with our online specials: www.TheCVD.com/rocky-mtn-resorts. 800-672-9289. Lodging: Open All Year, \$79-\$429, Off-season rates available. See our ad. SUITES AT THE BLUE DOOR INN 2 - Luxury Suites: No cleaning fees. No min. stay. Excellent value: Fireplace, Jacuzzi, outdoor living space, swimming pool, hot tub. www.TheCVD.com/suites-blue-door. 970-586-4421. Lodging: Open All Year, \$79-\$219.

SUNSHINE MOUNTAIN LODGE AND CABINS A A 1888 Nr Estes Park. 6 cabins, family reunions. SMOKE FREE! 303-747-2840. See our listing under Allenspark.

RV Sales, Services & Rentals

HELPFUL INFORMATION ON RV TYPES AND STYLES Conveniences range from the basics -- running water, cooking & bathroom facilities, and a power source (either electricity or liquid propane) to added comforts like air conditioning, entertainment systems and slide-out rooms. www.TheCVD.com/RVservices. See our ad on page 5.

DM RV REPAIR In Loveland, since 1999, here to make your travels happy and trouble free. Warranty repair facility for all component manufactures. Certified for all components. www.TheCVD.com/dmmobilerv. 970-461-2424. See our ad under Loveland Area.

FORT COLLINS incl Windsor

— also see Longmont, Loveland, Poudre River Canyon, Red Feather Lakes Area ____ North Central Region ____

COLORADO WELCOME CENTER AT FORT COLLINS 3745 E Prospect Rd #105, Fort Collins CO 80525; 970-491-3583. www.TheCVD.com/welcomeftcollins.

WINDSOR CHAMBER OF COMMERCE 421 Main St, Windsor CO 80550; 970-686-7189.

ARCHER'S POUDRE RIVER RESORT, CABINS, CAMPING, STORE ♠ ▲ ♣ ↓ ♣ ☆ ♣ ♀ ↔ ☆ See our listing under Poudre River Canyon.

LORY STATE PARK A ③ A mountain bike park: trails, pump track, jump courses. Backcountry camping. 970-493-1623. lory.park@state.co.us. Camping Open 5/26-9/4. ROCKY MOUNTAIN ADVENTURES: RAFTING, KAYAKING, FISHING, ATVING TOURS 🖽 Hamily Fun. 800-858-6808. See our ad under Estes Park.

RV Sales, Services & Rentals

HELPFUL INFORMATION ON RV TYPES AND STYLES Conveniences range from the basics -- running water, cooking & bathroom facilities, and a power source (either electricity or liquid propane) to added comforts like air conditioning, entertainment systems and slide-out rooms. www.TheCVD.com/RVservices. See our ad on page 5.



RV WORLD LLC -- SALES, SERVICE, RENTALS CAMPING ADVENTURE AND RELAXATION AWAIT YOU! Want to purchase, gear up or "try before you buy"? RENT a travel trailer for 3&7 days; Summer Rates 5/15-10/31; Winter Rates 11/1-5/14. You must be 25 yrs old to rent. 4401 East Prospect, Fort Collins CO 80525. www.TheCVD.com/rvworld. 888-496-8778; 970-493-5400. See our ad.

FORT MORGAN incl Akron, Brush, Keenesburg, Orchard — also see Julesburg, Sterling — Eastern Region

FORT MORGAN AREA CHAMBER OF COMMERCE 300 Main St, Fort Morgan CO 80701; 800-354-8660. www.TheCVD.com/fortmorganchamber.

MORGAN COUNTY TOURISM Where the Prairie Meets the Sky: Jackson Lake State Park, Longmeadow Game/Clays Club, Sweney Cycle Park. 231 Ensign St, Fort Morgan CO 80701. www.TheCVD.com/morgan-county-tourism. 970-542-3508.

EASTERN COLORADO ROUND-UP: RODEO AND CARNIVAL ► July 2019. 42-ft tall vintage Ferris Wheel, sled pull, PRCA rodeo. 552 W 2nd, Akron CO 80720. www.TheCVD.com/rounduprodeo. 970-345-2760. Open 7/25-7/29.

JACKSON LAKE STATE PARK A. Boat, fish, swim, 242 campsites, OHV area, wildlife viewing. 970-645-2551. jackson.lake@state.co.us. Camping Open All Year.

THE WILD ANIMAL SANCTUARY ► Journey down our Mile Into The Wild Walkway, see lions, tigers and bears; running, playing and living together. Our 720 acre are dedicated to rescuing large carnivores; visit our sanctuary 30 miles east of Denver. 1946 County Road 53, Keenesburg CO 80643. www.TheCVD.com/animal-sanctuary. 303-536-0118. Open All Year. See our ad on page 3.

FOWLER — Eastern Region

FOWLER RV PARK A. Family Friendly. Shower house, firepit, coin laundry. Public Pool next door. Pets Welcome. LOC: 30 miles east of Pueblo. www.TheCVD.com/fowlerrvpark. 719-263-4287. Camping Open All Year. Tent \$10. RV \$30.

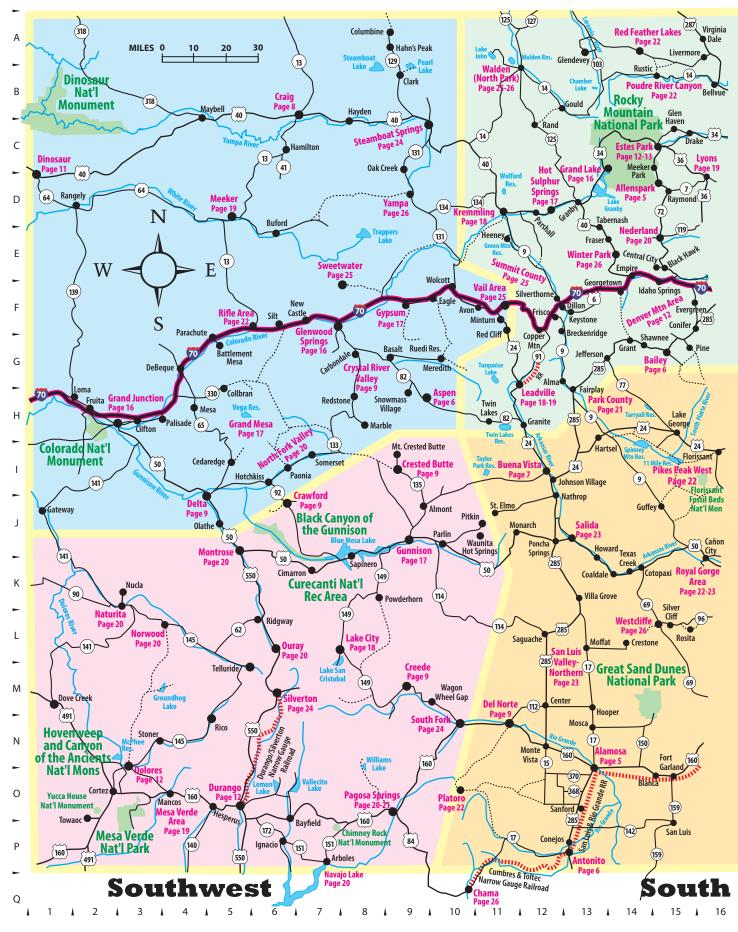


٧

Northwest

North

2 3 6 . 7 8 Y. 9 Ţ 10 . 11 12 13 14 1 T. 5 V 15





Page 16 Glenwood Springs - Grand Lake Area

(Symbols: see Legend pg. 5 and 16)

	Cabin/Cottage		moter a noter		Groups/Reunions	X	Pets Welcome		Attraction	rit .	Horse Rides	1	Hunting	Cross-Country Skiing
닐 🎰	Vacation Home		Bed & Breakfast		Weddings/Elope	. .	Guest Horses	***	By Water	26	ATV/UTVing	~~	Golfing	🏂 Snowshoeing
	Condo & Suite	, FP	RV Park	•	Romance Pkgs	۳٩	Restaurant		Rafting	~~ ~	Jeeping/4WD	*	Winter Lodging	🛓 Snowmobiling 🛛 🖸
ŭ ≙	Lodge	Δ	Tent Camping	khi	Family Friendly	2.	Swimming Pool	<u></u>	Hot Springs	5	Fishing	×	Skiing/Boarding	More Fun Stuff
NIGHTLY RATES Listed are for 2019 On-Season: Lodging rates are per rental unit; Camping rates are for 2 adults per site. Ask about multi-night discounts. Visit: www.TheCVD.com														

GLENWOOD SPRINGS incl Hanging Lake National Natural Landmark — also see Crystal River Valley, Gypsum, Rifle, Sweetwater — Northwest Region

GLENWOOD SPRINGS VISITOR CENTER 802 Grand Ave, Glenwood Springs CO 81601. 970-945-6580. www.TheCVD.com/visitglenwoodsprings.

ADVENTURE PARAGLIDING - TANDEM FLIGHTS - GLENWOOD SPRINGS

© Experience for yourself the freedom and exhilaration -- You will fly tandem, with a certified instructor. www.TheCVD.com/paragliding. 970-274-1619. Open 5/1-10/31.

AJ BRINK OUTFITTERS AT SWEETWATER LAKE A MAT Horseback, winter rides. Pack trips. 970-524-7344. See our listing under Sweetwater. See our ad under Vail Area.

AMI'S ACRES CAMPGROUND ▲ ➡ X[©] Surrounded by mountains! Welcome large RVs. 30/50 amp full hookups. Secluded tent sites with views overlooking The Colorado River. Friendly pets are welcome @ RV sites ONLY. Sorry, no pets @ tent sites. Close to numerous activities. 2-1/2 miles from Hot Springs Pool. Reduced rates for weekly, monthly stays. LOC: 50235 Hwy 6, Glenwood Springs C0 81602. www.TheCVD.com/amisacrescg. Call for details: 970-945-5340. Camping Open 3/15-11/15. Tent \$28. RV \$25-\$40.

AVALANCHE RANCH: CABINS AND HOT SPRINGS A BY No-smoking. Pets Welcome. 970-963-2846. See our listing under Crystal River Valley.

CRYSTAL RIVER JEEP TOURS ㅎㅎ Guided tours to historic Crystal Mill, Lead King Basin loop. In Marble. 970-963-1991. See our listing under Crystal River Valley.

DEFIANCE RAFTING H Raft like a LOCAL! Family-friendly whitewater rafting trips on the Colorado and Roaring Fork rivers. 1308 CR 129, Glenwood Springs CO 81601. www.TheCVD.com/defiancerafting. 970-404-3022. Open 5/15-10/15.

GLENWOOD SPRINGS JEEP RENTAL - JEEP WRANGLERS and We offer outdoor adventure; rental a Jeep to explore the backcountry around Glenwood Springs. See Hubbard's Cave! www.TheCVD.com/glenwood-jeep-rental. 970-439-5337.

IRON MOUNTAIN HOT SPRINGS ALONG THE COLORADO RIVER ♥ Large family pool! 16 small pools! Natural, thermal mineral water. 281 Centennial St, Glenwood Spgs. www.TheCVD.com/iron-mountain. 970-945-4766. Open All Year.

RODEWAY INN - GLENWOOD SPRINGS ⊨ Cable TV, Jacuzzi, fireplace, king bed, microwave, coffeemaker, mini-frig, WiFi. Cont'l breakfast. 800-456-6685. www.TheCVD.com/rodewayinnglenwood. Lodging: Open All Year, \$60-\$150.

GRAND JUNCTION incl Colorado National Monument, Fruita, Loma. Palisade

also see Grand Mesa Area, North Fork Valley, Rifle
 Northwest Region

COLORADO WELCOME CENTER AT FRUITA 340 Hwy 340, Fruita CO 81521; 970-858-9335. www.TheCVD.com/welcomefruita.

PALISADE CHAMBER OF COMMERCE 305 S Main St - Ste 102, Palisade CO 81526; 970-464-7458. www.TheCVD.com/palisadechamber.

VISIT GRAND JUNCTION 740 Horizon Dr, Grand Junction CO 81506; 800-962-2547. www.TheCVD.com/grandjunctioncvb.

HIGHLINE LAKE STATE PARK A. SWIM BEACH, jet ski, fish, campsites, picnic, hike, bike, boat. 970-858-7208. highline.park@state.co.us. Camping Open All Year.

JAMES M ROBB-COLORADO RIVER STATE PARK A. Campsites! Play, fish, raft, trails. 970-434-3388. colorado.river.park@state.co.us. Camping Open All Year.

KOA GRAND JUNCTION -- WESTERN COLORADO ▲ ▲ ↔ WiFi at all sites! On Hwy 50 S of Grand Junction. Level, shade trees, full hookups, BIG RIGS, long pull-thrus. Tent sites, KOA cabins and deluxe cabins. Seasonal pool, laundry, tiled showers, LP gas. DAY TRIPS Offer Year Round Recreation: Colorado National Monument and Grand Mesa National Forest. Day/wk/mon rates. 2819 Hwy 50, Grand Junction CO 81503. www.TheCVD.com/bigj. 800-562-1510; 970-242-2527. Lodging: Open All Year, \$64-\$130, Off-season rates available. Camping Open All Year. Tent \$34. RV \$43-\$62. MOONDANCE RV AND CAMPGROUND ▲. ♣ Off I-70. Luxury sites, bathrooms, laundry. 774 23rd Rd, Grand Junction CO 81505. www.TheCVD.com/moondancervcamp. 970-245-0769. Camping Open All Year. Tent \$20. RV \$40-\$50.

RV Sales, Services & Rentals

HELPFUL INFORMATION ON RV TYPES AND STYLES Conveniences range from the basics -- running water, cooking & bathroom facilities, and a power source (either electricity or liquid propane) to added comforts like air conditioning, entertainment systems and slide-out rooms. www.TheCVD.com/RVservices. See our ad on page 5.

OUTDOORSY RV RENTALS - PEER-TO-PEER RV RENTAL MARKETPLACE Outdoorsy is the world's largest and most trusted peer-to-peer RV rental marketplace. Rent the perfect RV or Trailer for your next adventure. From Grand Junction to Colorado Springs, from Denver to Durango as well as nationwide across USA and Canada, Outdoorsy makes the outdoors accessible. www.TheCVD.com/outdoorsy-rv-rentals. 877-723-7232. See our ad on page 27.

GRAND LAKE AREA incl Granby, Rocky Mountain National Park — also see Hot Sulphur Springs, Kremmling, North Park Area, Winter Park — North Central Region

GRANBY CHAMBER OF COMMERCE& VISITORS CENTER 516 E Agate, Granby CO 80446. www.TheCVD.com/granbychamber. 970-887-2311.

GRAND LAKE CHAMBER OF COMMERCE ► ▲ ☆ Stroll along the boardwalk or lakefront. Enjoy sunny days, shops, restaurants, winter recreation. www.TheCVD.com/gograndlake. 800-531-1019. See our ad on page 27.

COLORADO CABIN ADVENTURES - COMFORTABLY RUSTIC ☆ ▲ ↔ 1,2,3-BR cabins on Colorado River. Gas log frpl, updated kitchen, baths, BBQ grills. Grp Bunkhouse. www.TheCVD.com/coloradocabin. 970-509-0810. Lodging: Open All Year, \$159-\$329.

COLUMBINE CABINS - PET FRIENDLY 🛆 🔊 🖄 🏹 🥆 🎄

STAND-ALONE clean, cozy cabins and larger suites on Grand Lake's Main Street. WiFi, Cable TV, linens, most w/gas fireplaces. Sleep 1-14. Firepit, hot tub, charcoal grills, picnic tables. Plenty of parking. Walk to all of town. 2-1/2 blocks from 2 lakes, 1 mile from Rocky Mountain National Park. LOC: 416 Grand Ave, Grand Lake CO 80447. www.TheCVD.com/columbinecabinsgrandlake. RATES: Nightly, weekly, monthly rentals, based on season, and occupancy. 970-627-0800. Lodging: Open All Year, \$100-\$449.

ELK CREEK CAMPGROUND AND RV PARK S A FAMILY PLACE near RMNP. WiFi. 143 CR 48, Grand Lake CO 80447. www.TheCVD.com/elkcreekcamp. 970-627-8502. Lodging: Open 5/15-10/5, \$65-\$75. Camping Open 5/15-10/5. Tent \$32. RV \$40-\$52.

GRAND ADVENTURES OUTDOOR ACTIVITY CENTER: SNOWMOBILING AND ATVING 他感達 970-726-9247. See our ad under Winter Park.

GRAND ESCAPE COTTAGES At the End of the Boardwalk -- a stone's throw from the Lake. Furnished, kitchens, kitchenettes, Cable TV, WiFi, some fireplaces. www.TheCVD.com/grand-escape. 970-627-3410. Lodging: Open All Year, \$139-\$329.

ON THE TRAIL RENTALS: ATVS, UTVS AND SNOWMOBILES 26 130 miles of groomed trails. Unguided snowmobile rentals; rent at the trailhead! GUIDED TOURS. Summer Rentals: ATVs, 4,5,6-person Side-By-Sides, on 130 miles of trails. 1447 CR 91, Grand Lake CO 80447. WINTER or SUMMER Rentals -- 10% Weekday discounts. www.TheCVD.com/onthetrailrentals. 970-627-0171. Open All Year.

ROCKY MOUNTAIN ADVENTURES: RAFTING, KAYAKING, FISHING, ATVING TOURS A HAR Family Fun. 800-858-6808. See our ad under Estes Park.

WINDING RIVER RESORT VILLAGE: A FAMILY DESTINATION ▲ 小 → 林 ● 前 160 acres, adjacent to Rocky Mountain National Park and Arapaho National Forest. FAMILY REUNION PARADISE. Spacious RV and tent sites, horse/camp sites with pens, lodge rooms and cabins. FREE WiFi. Horse, Hay, and Sleigh Rides. Chuckwagon Breakfasts and Suppers. Fish, disk golf, hike. LOC 1447 CR 91, Grand Lake CO 80447. www.TheCVD.com/windingriverresort. 970-627-3215. Lodging: Open All Year, \$125-\$355. Camping Open 5/25-9/30. Tent \$38. RV \$49-\$57.



GRAND MESA AREA incl Cedaredge, Collbran

– also see Crystal River Valley, Crawford, Delta, Grand Junction, North Fork Valley Northwest Region

CEDAREDGE AREA CHAMBER OF COMMERCE 245 W Main, Cedaredge CO 81413. 970-856-6961. www.TheCVD.com/cedaredgecc.

GRAND MESA BYWAY WELCOME CENTER 388 S Grand Mesa Dr, Cedaredge CO 81413. 970-856-7554. www.TheCVD.com/grandmesawelcome.

THUNDER MOUNTAIN LODGE - MODERN CABINS, SNOWMOBILE TOURS AND RENTALS 📾 🖼 🕸 📥 Overlooks 2 lakes on top of Grand Mesa, surrounded by 300 more lakes in National Forest: Fish, hike, boat, mtn bike, snowshoe, XC ski, snowmobile, hunt. CABINS: kitchens, bathrooms, sleep 2-8. PETS WELCOME! On-Site Rentals: boats, snowmobiles. Picnic Area: tables, BBQ grill, firepit. Restaurant 1/2-mile down road. LOC: 20703 Baron Lake Dr, Cedaredge CO 81413. www.TheCVD.com/thundermountainlodge. 970-856-6240. Lodging: Open All Year, \$110-\$180.

VEGA STATE PARK 🖻 🛦 📭 Winter/Summer campsites, cabins. Snowmobile. Fish. 970-487-3407. vega.park@state.co.us. Lodging: Open All Year. Camping Open All Year.



San Isabel Area

 also see Pueblo, Royal Gorge Area, Walsenburg, Westcliffe - South Central Region

GREENHORN VALLEY CHAMBER OF COMMERCE 4497 Bent Brothers Blvd, Colorado City CO 81019; 719-676-3000. www.TheCVD.com/greenhornvalleychamber.

PINE LODGE - COLORADO MOUNTAIN CABINS new Quiet getaway. Cabins: kitchens, BBQ grills, WiFi. Walk: restaurant, lake, boat rentals, hike, bike trails. www.TheCVD.com/pinelodge. 719-489-2686. Lodging: Open 3/15-10/31, \$80-\$150.

TABLE MOUNTAIN LODGE VACATION HOME 📾 📾 🕸 QUIET HOLIDAY HOME on Table Mtn overlooking the Greenhorn Valley. Wheelchair access. Bird watching. Golden aspen in fall. Snow makes mountain and forest beautiful. Owned by Fred & Carolyn Ettleman. LOC: 1mi off Hwy 165 in Rye. www.TheCVD.com/tablemountainlodge. 800-707-1890; 719-489-3554. Lodging: Open All Year, \$150-\$600.

GUNNISON AREA incl Almont, Blue Mesa Reservoir/Lake, Ohio City, Pitkin

also see Crested Butte, Lake City

Southwest Region

GUNNISON COUNTRY CHAMBER AND VISITOR CENTER 500 E Tomichi Ave. Gunnison CO 81230; 970-641-1501. www.TheCVD.com/gunnisonchamber.

ALMONT RESORT - A FAMILY RESORT 🏚 📅 Est 1893. Riverfront mountain cabins and vacation homes. Full service restaurant and lounge. In Almont CO. www.TheCVD.com/almontresort. 970-641-4009. Lodging: Open All Year, \$75-\$800.

ARROWHEAD MOUNTAIN LODGE, RESTAURANT AND BAR AT Btwn Montrose and Gunnison off Hwy 50. 970-862-8206. See our listing under Montrose.



BLUE MESA FISHING - GUIDED LAKE AND ICE-FISHING S Fun, exciting fishing trips 365 days a year for all ages! We specialize in trolling, casting, jigging and ICE FISHING for salmon, lake trout, perch, brown, and rainbow trout on Colorado's largest reservoir! www.TheCVD.com/bluemes BOOK YOUR TRIP TODAY! Call Robby 719-649-3378. Open All Year. See our ad. www.TheCVD.com/bluemesafishing.



CATTLEMEN'S DAYS - ANNUAL GUNNISON RODEO
The Granddaddy of Colorado Rodeos! 119th Annual Rodeo (July 10-13, 2019): county fair, carnival, live music. At the Fred R. Field Western Heritage Center, 1blk S of Hwy 50 in Gunnison. www.TheCVD.com/cattlemandays. 970-641-1501. See our ad.

COLORADO ADVENTURE RENTALS: ATVS, UTVS AND SNOWMOBILES 🚓 🚣 Experience Colorado's off-road trails on our ATVs & snowmobiles. Rates include insurance, helmets & instruction. Rental locations are in Gunnison, Blue Mesa, Almont, Taylor Park, Crested Butte. Rent & ride out from many locations. Rates include gas as well. www.TheCVD.com/almontatv; 970-641-3525. Open All Year.

FERRO'S BLUE MESA RANCH AND GUIDE SERVICE A Cozy cabins: kitchens, TV, BBQ. Adj to Blue Mesa Lake, Nat'l Forest, Black Canyon. 5% Military disc. www.TheCVD.com/ferrosbluemesa. 970-641-4671. Lodging: Open 4/15-11/30, \$49-\$99.

KREUGER RANCH CABINS 🎰 Working ranch, 500 private acres. Trout fishing. Unguided hunting. www.TheCVD.com/kreugercabins. 970-210-0600. Lodging: Open 5/31-11/15, \$27-\$95, Off-season rates available. Camping Open 5/31-11/15. RV \$27.

LOST CANYON RESORT: CABINS ON THE BEAUTIFUL GUNNISON

RIVER 🏚 🚛 🐋 RIVER GOLD-MEDAL -- EXTENSIVE FISHING RIGHTS. No RVs, no store, no TV. Comfortable log cabins have full kitchens, bathrooms; FULLY_SUPPLIED: bedding, linens, kitchen_utensils. WE ARE: people-friendly, children-friendly, pet-friendly. Our front yard is 1/4 mile of the beautiful Gunnison River. LOC: 8 miles N of Gunnison, 20 miles S of Crested Butte. 8264 Hwy 135, Gunnison CO 81230. www.TheCVD.com/lostcanyonresort. Call 970-641-0181. Lodging: Open 5/1-11/30.

MOTHER LODE RV PARK Vacation off the beaten path in the mountains in a historic mining valley 20 miles NE of Gunnison near Pitkin and the Alpine R&R Tunnel. Full hookup RV sites. Pets Welcome. Ride your ATV into the National Forest. LOC: 8458 CR 76, Ohio City CO 81237. www.TheCVD.com/mother-lode. 409-789-5318. Camping Open 5/1-11/30. RV \$55.



Check into Paradise: www.QuartzCreekLodgePitkin.com

QUARTZ CREEK LODGE IN PITKIN 🖽 🖼 🛪 🥆 Adventure Beckons You! In Gunnison National Forest near Quartz Creek. Rooms with full kitchens, concierge services, WiFi. Bird Sanctuary. Snack shop. Hunting and Fishing Licenses sold here! Ice Cream Socials and Gold Panning! www.TheCVD.com/guartz-creek-lodge. Packages Available: 970-641-6174. Lodging: Open 6/1-11/11, \$130-\$180. See our ad.

THREE RIVERS RESORT & OUTFITTING RAFT, FISH, KAYAK

🏚 🗗 🗣 👬 🚛 🏷 🍬 🗢 👯 🕸 💌 10 mi N of Gunnison in Almont along Taylor River. Riverfront cabins, lodge rooms, vacation homes. TRIPS DAILY: raft, fish, kayak. Orvis fly shop, store, BBQ restaurant. 130 CR 742, Almont CO 81210. www.TheCVD.com/3riversresort. 888-761-3474. Lodging: Open All Year, \$105-\$525, Off-season rates available. Camping Open 5/1-12/1. RV \$55. See our ad under Crested Butte.

GYPSUM

– also see Glenwood Springs, Sweetwater, Vail Area Northwest Region

AUNT SARA'S RIVER DANCE RV RESORT AND CAMPGROUND

🛦 🗣 🐳 💌 🛛 SKIERS - SKI VAIL OR BEAVER CREEK! Spacious sites. paved parking, 50amp hookups, natural landscaping. BIG RIG Friendly! Separate tent area. Trophy trout fishing along 1-1/2mi of private Eagle River frontage. Enjoy tubing, rafting, hiking, horseback rides. LOC: 40 miles west of Vail, 30 miles east of Glenwood Springs, near Gypsum: 6700 US Hwy 6, Gypsum CO 81637. www.TheCVD.com/auntsaras. 720-933-9212. Camping Open All Year. RV \$40. See our ad under Vail Area.

GYPSUM CREEK GOLF COURSE 🖋 🏽 Open to the public, banquet room, clubhouse, bar/lounge, catering, chipping area, club rentals, dress code, driving range, golf lessons, RV and family car parking, practice greens, golf pro, pro shop, restaurant, sand practice, walking allowed, pickle ball courts, tennis court, pool in summer, groomed XC ski trails. www.TheCVD.com/gypsum-creek-golf. 970-524-6200.

HOT SULPHUR SPRINGS incl Parshall also see Grand Lake Area, Kremmling - North Central Region

HOT SULPHUR SPRINGS CHAMBER OF COMMERCE SC Quiet town along the CO River, surr'd by Arapaho Nat'l Forest. Trails to hike, bike, snowshoe & more! www.TheCVD.com/hotsulphurchamber. 970-531-7588. See our ad on page 27.

WILLIAMS FORK LODGING A Unspoiled views of Milky Way. Nature at it's Best. Remote, 40 acres, access to national forest, near Williams Fork Reservoir. www.TheCVD.com/williamsforkvacation. 970-725-3336. Lodging: Open All Year, \$75-\$350.

JULESBURG incl Haxtun, Holyoke - also see Fort Morgan, Sterling - Eastern Region

COLORADO WELCOME CENTER AT JULESBURG 20934 CR 28, Julesburg CO 80737; 970-474-2054. www.TheCVD.com/welcomejulesburg.

HOLYOKE CHAMBER OF COMMERCE 212 S Interocean, Holyoke CO 80734; 970-854-3517. www.TheCVD.com/holyokechamber.

KREMMLING

— also see Grand Lake Area, Hot Sulphur Springs, Summit County
 — North Central Region

KREMMLING AREA CHAMBER OF COMMERCE: YEAR-ROUND RECREATION Keservoirs, rivers, ranch land, narrow canyons, wildlife. Kremmling CO 80459. www.TheCVD.com/kremmlingchamber. 970-724-3472. See ad on page 27.

MUDDY CREEK CABINS AT THE BASE OF KREMMLING CLIFFS ▲ ▲ 10 Classic log cabins on 8 acres. FREE WiFi. Kitchenettes, 1 BR, bath, gas grill, log dining table, gas frpl, comfortable Queen sofa bed. NEAR stream and river fishing: trout (rainbow, brown). 315 River Lane, Kremmling CO 80459. www.TheCVD.com/riveroflife. 970-724-9559. Lodging: Open All Year, \$109-\$149, Off-season rates available.

WILLIAMS FORK LODGING A Unspoiled views of Milky Way, remote get away, access Nat'l Forest, Reservoir. 970-725-3336. See our listing under Hot Sulphur Springs.

LAKE CITY

— also see Creede, Gunnison Area — Southwest Region

LAKE CITY/HINSDALE COUNTY CHAMBER OF COMMERCE 800 Gunnison Ave, Lake City CO 81235; 970-944-2527. www.TheCVD.com/lakecitychamber.

ALPINE VILLAGE CABINS - ON TOP OF THE ROCKIES ☆ Rustic log cabins: Kitchenettes, WiFi, sitting areas, TV. BRING YOUR PET. In Lake City CO 81235. www.TheCVD.com/alpinevillage. 970-944-2266. Lodging: Open 6/1-9/30, \$90-\$130.

CASTLE LAKES CAMPGROUND AND CABINS ☆ ☆ it it is 14,000' Mountain Peaks surround 2 private lakes. Rec room, pool tables, laundry, showers. FREE WiFi in lodge and nearby area. Full RV hookups. Tent sites. Fully equipped 1-2-3-bedroom cabins. Guests fish on-site (fee). Pets stay w/restrictions. LOC: Above Lake San Cristobal on Cinnamon Pass Road, along the Alpine Loop Backcountry Byway. Lake City CO 81235. www.TheCVD.com/castlelakesresort. 970-944-2622. Lodging: Open 5/23-10/1, \$60-\$250. Camping Open 5/23-10/1. Tent \$27. RV \$32-\$35.

 FARABEE JEEP RENTALS - COLORADO
 Colorado
 Drive top-of-line, off-road-ready

 Jeep Wranglers to spectacular sights! LOC: Colorado - Lake City, Silverton; California
 Death Valley. www.TheCVD.com/farabeejeep. 877-970-5337. Open All Year.

G&M CABINS - DOWNTOWN LAKE CITY ☆ *↔* Cabins: kitchens, 1&2 BR. Some screened porches. FREE WiFi. No smoking or pets. www.TheCVD.com/gmcabins. 970-944-2282. Lodging: Open 5/1-10/30, \$100-\$165, Off-season rates available.

OLEO RANCH - COLORADO VACATION CABINS ☆ Private log cabins. PETS WELCOME. Cebolla Creek's best fishing. www.TheCVD.com/oleo-ranch. RESERVE: Doug Goodwin 281-728-0267. Lodging: Open 5/24-9/30, \$190-\$335.

SPORTSMAN OUTDOORS: FLY SHOP, FLY-FISHING TRIPS, SCENIC TOURS, GUIDED HIKES Society Outdoor Adventure in San Juan Mtns! Fly-fishing trips/classes, 4WD tours, guided hikes, snowshoe trips. KNOWLEDGE: locations, logistics. Shuttle to trailheads. STORE: clothes, footwear, gear, rentals, FUDGE! 238 S Gunnison Ave, Lake City CO 81235. www.TheCVD.com/sportsmanlakecity. 970-944-2526. Open All Year.

TEXAN RESORT ESTATES CABINS Characterize Constant States Lest 1946. 38 cabins and mountain homes. Spacious rentals, tasteful decor, microwaves, Cable TV, WiFi, king or queen beds, some fireplaces. RIVERSIDE ACTIVITIES: fishing, hiking trails, horseshoes, volleyball. LOC: 860 CR 142, Lake City CO 81235. www.TheCVD.com/texan-resort-cabins. Reserve early: 970-944-2246. Lodging: Open All Year, \$141-\$511, Off-season rates available.

WAGON WHEEL CABINS ☆☆☆☆ Cabins with full kitchens walking distance to everything in town. WiFi, Direct TV, Pet Friendly, Children's Park on-site. 970-944-2264; 325-436-8558. www.TheCVD.com/wagon-wheel-cabins. Lodging: Open 5/1-11/19.



LAMAR incl Bent's Old Fort National Monument, Hasty — Eastern Region

COLORADO WELCOME CENTER AT LAMAR 109 E Beech St, Lamar CO 81052; 719-336-3483. www.TheCVD.com/welcomelamar.

LAMAR CHAMBER OF COMMERCE 109 A East Beech St, Lamar CO 81052; 719-336-4379. www.TheCVD.com/lamarchamber.

JOHN MARTIN RESERVOIR STATE PARK A. Campsites, waterfowl hunting, fishing, boating. 719-829-1801. john.martin.park@state.co.us. Camping Open All Year.



I-866-386-3936 • www.Leadville-Train.com

LEADVILLE/LAKE COUNTY CHAMBER 809 Harrison Ave, Leadville CO 80461; 888-532-3845. www.TheCVD.com/leadvillechamber.

BUCKEYE CABINS - LEADVILLE VACATION RENTALS ☆ ♥ 𝔅 Cozy, log cabins with woodstove. Borders National Forest: watch wildlife, fly-fish, mountain bike, hike. Copper Mountain 15 miles. SKI & ROMANCE PACKAGES. www.TheCVD.com/buckeyescabin. 970-390-4550. Lodging: Open All Year, See our ad.



Buckeye's Cabin A Step Closer To Heaven at 10,000 Feet LEADVILLE www.BuckeyeCabin.net

GRAND WEST VILLAGE RESORT 🏚 📾 🏶

A mountain vacation along the Top of the Rockies Scenic Byway near the resort villages of: Summit County, historic Leadville, and Ski Cooper. Modern attached-cabins and vacation homes 1, 2 or 3 bedrooms. Tucked in the woods 5 minutes north of Leadville. Fish Turquoise Lake. We are a No Smoking and No Pets facility! Plan your family's summer or winter vacation: www.TheCVD.com/grand-west. Lodging: Open All Year.

HIGH COUNTRY TOURS: SNOWMOBILE TOURS, SNOW TUBING AND UNGUIDED RENTALS ♠▲ ∞ 970-668-9945. See our ad under Summit County.

LEADVILLE CO & SOUTHERN RAILROAD CO 👯 🕨

The Journey is full of panoramas of the Arkansas River Valley and tells the historical narratives of Leadville. DISCOVER A TRUE GEM high above the clouds in the Colorado Rocky Mountains. Spectacular views as you go through forests of aspen and pine. The best part is entering the untamed wilderness! IN FALL, see brilliant colors. IN SUMMER, see wildflowers meadows. Enjoy a relaxing ride for WILDLIFE VIEWING. The train stops before the Climax Molybdenum Mine. Get off the train for 15 minutes: take pictures and wander. www.TheCVD.com/leadvillerailroad. 866-386-3936. Open 5/27-10/8. See our ad.

NATIONAL MINING HALL OF FAME AND MUSEUM | MATCHLESS MINE TOURS ► © Discover the colorful history of Mining at the Smithsonian of the Rockies! Comprehensive mining & mineral collections. TOURS: famous Matchless Mine and Baby Doe Tabor Cabin: daily in summer. 120 W 9th St, Leadville CO 80461. www.TheCVD.com/mining-museum. 719-486-1229. NMHFM Open All Year.

SNOWY PEAKS RV PARK A. PS 28 H RV & tent sites, trees. Clubhouse, campfires. 800-954-8481. See our ad under Buena Vista Area.

TIMBERLINE MOTEL AND FAMILY KITCHENETTE STUDIOS ⊨ tht On Hwy 24. HBO, WiFi, refrigerator, microwave, private bath. 216 Harrison Ave, Leadville CO 80461. www.TheCVD.com/timberlinemotel. 800-352-1876. Lodging: Open All Year.

TWIN LAKES INTERLAKEN BOAT TOURS ► Magnificent scenery, wildlife, folklore. Guided tour of old Interlaken Resort, 2-hr boat tour on glacially formed Lakes. www.TheCVD.com/twin-lakes-boat. RESERVATIONS: 866-936-3654. Open 6/1-9/30.

TWIN LAKES ROADHOUSE LODGE AND CABINS ☆ ↔ AAA approved. "Green" Porches. WiFi. Free Breakfast. Near Mt Elbert Trailhead. 719-486-9345. www.TheCVD.com/twinlakesroadhouse. Lodging: Open 5/15-10/15, \$1014-\$235.

RV Sales, Services & Rentals

HELPFUL INFORMATION ON RV TYPES AND STYLES Conveniences range from the basics -- running water, cooking & bathroom facilities, and a power source (either electricity or liquid propane). www.TheCVD.com/RVservices. See our ad on page 5.

SNOWY PEAKS RV RENTALS AND RV STORAGE Pop-up campers & travel trailers Rentals. 800-954-8481; 719-395-8481. See our ad listing Buena Vista Area.

LIMON incl Genoa — also see Burlington — Eastern Region

LIMON CHAMBER OF COMMERCE 205 E Avenue, Limon CO 80828; 719-775-9418. www.TheCVD.com/limonchamber.

GENOA RV PARK, CAMPGROUND AND CAFE A. The full service RV Park with tent sites, clubhouse, bathhouse, laundry. All pets are allowed in your RV and on leads when out of RVs. Conveniently located 8 miles east of Limon, CO on I-70 at exit 371. Our Café is next door. 402 Main St, Genoa CO. www.TheCVD.com/genoa-rv-park. 719-763-2155. Camping Open All Year.

LONGMONT

- also see Boulder, Fort Collins, Loveland - North Central Region

LONGMONT AREA CHAMBER OF COMMERCE 528 N Main St, Longmont CO 80501; 303-776-5295. www.TheCVD.com/longmontcc.

VISIT LONGMONT 512 4th Ave, Longmont CO 80501; 303-776-9011. www.TheCVD.com/longmontarea.

ST. VRAIN STATE PARK A. # 87 campsites, most near ponds. Excellent fishing and bird watching. 303-678-9402. st.vrain.park@state.co.us. Camping Open All Year.

RV Sales, Services & Rentals

HELPFUL INFORMATION ON RV TYPES AND STYLES Conveniences range from the basics -- running water, cooking & bathroom facilities, and a power source (either electricity or liquid propane). www.TheCVD.com/RVservices. See our ad on page 5.



BOULDER RV SERVICE AND SUPPLY CENTER ALL Makes, ALL Models of RVs, Truck Campers, Towables, and Trailers -- boat, utility, livestock. Our goal is to earn your business as your ONE STOP SHOP for your RV service and supply needs. Convenient to Estes Park, Lyons And Louisville. TWO LOCS: Longmont 451 SAndersen St; Boulder 2875 30th St. www.TheCVD.com/boulder-rv-service. 303-449-5660. See our ad.

LOVELAND AREA incl Berthoud, Greeley

— also see Estes Park Area, Fort Collins, Longmont — North Central Region

BERTHOUD AREA CHAMBER OF COMMERCE & VISITORS CENTER 428 Mountain Avenue, Berthoud CO 80513; 970-532-4200. www.TheCVD.com/berthoudareachamber.

EVANS AREA CHAMBER OF COMMERCE 3819 Saint Vrain St Ste C, Evans CO 80620; 970-330-4204. www.TheCVD.com/evanschamber.

GREELEY CHAMBER OF COMMERCE & VISITORS BUREAU 902 7th Ave, Greeley CO 80631; 800-449-3866. www.TheCVD.com/greeleycvb.

LOVELAND VISITOR CENTER 5400 Stone Creek Cir, Loveland CO 80538; 970-667-3882. www.TheCVD.com/lovelandvisit.

BOYD LAKE STATE PARK A 🗭 148 campsites! 1,700 acre reservoir, swim beach, boat, fishing, trails. 970-669-1739. boyd.lake@state.co.us. Camping Open All Year.

FIRESIDE CABINS - AT THE FOOT OF THE ROCKIES A * In foothills West of Loveland. WiFi, A/C, TV, electric log frpl. On Hwy 34. www.TheCVD.com/firesidervpark. 970-667-2903. Lodging: Open All Year, \$70-\$85. Camping Open All Year.

RIVERVIEW RV PARK AND CAMPGROUND Shaded RV sites, tent sites. Fish River here! In Loveland CO. www.TheCVD.com/riverviewcamp. 970-667-9910. Lodging: Open All Year. Camping Open All Year. Tent \$30-\$50. RV \$38-\$65.

RV Sales, Services & Rentals



DM RV REPAIR In Loveland, serving Northern Colorado and Southern Wyoming. We service, repair, install. Certified for all components for your Trailer, 5th Wheel, Motorhome or any other type of RV, Horse Trailer, Utility or Boat Trailer. We are a Warranty repair facility for all component manufactures. We are here to make your travels happy and trouble free. www.TheCVD.com/dmmobilerv.970-461-2424. See our ad.

OUTDOORSY Peer-to-peer RV rentals. Outdoorsy makes the outdoors accessible. www.TheCVD.com/outdoorsy-rv-rentals. 877-723-7232. See our ad on page 27.

RV WORLD LLC -- SALES, SERVICE, RENTALS RENT a travel trailer for 3&7 days. www.TheCVD.com/rvworld. 970-493-5400. See our ad under Fort Collins.

LYONS

- also see Allenspark, Boulder, Estes Park Area - Northwest Region

HIDEOUT CABINS The Access Park & Lyons, hot tubs, woodstoves, pet friendly. 866-611-6114. See our listing under Allenspark.

LAVERN JOHNSON PARK AND CAMPGROUND A. S W RV sites with full hookups and tent sites. Walking distance to restaurants, shops, and live music most summer nights. Near Steamboat and Rabbit Mountains; Hall Ranch and Heil Valley Ranch Open Space! Explore our trails. 19 miles to Estes Park and Rocky Mountain National Park. www.TheCVD.com/lavern-johnson. Reservations: 303-823-6150. Camping Open All Year. Tent \$20-\$50. RV \$40-\$50.

MIDDLE FORK CABINS, RAYMOND 合ンンジャント 1918 log cabin and 2 cozy getaway cabins for 2. 720-934-8315. See our listing under Allenspark.

— also see Dinosaur Area, Rifle — Northwest Region

~~~~~	~~~~~~~~~~~~~~~~~~~~~~~~~~~~~~~~~~~~~~~
Sable Mountain	The Mountains Are Calling!
Sable Munham	HOROLDHEIR RIDHRO
interior and	ELK HUNTING
Outfitters"	WILDERNESS FISHING
VM M M M M M	www.SableMountainOutfitters.com
~~~~~~~~~~~~~~~~~~~~~~~~~	~~~~~~~~~~~~~~~~~~~~~~~

MEEKER CHAMBER OF COMMERCE 710 Market St, Meeker CO 81641; 970-878-5510. www.TheCVD.com/meekerchamber.

BLUE SPRUCE INN Kodern spacious rooms, breakfast buffet, DirecTV, WiFi, guest svc. Near dining, Snowmobile, ATV. www.TheCVD.com/blue-spruce-inn-meeker. 970-878-0777. Lodging: Open All Year, \$100-\$150, Off-season rates available.

SABLE MOUNTAIN OUTFITTERS: FISHING, HUNTING, HORSE RIDES AND Personalized trips in the Flat Tops Wilderness and White River Nat'l Forest. The ultimate high country experience. Trail Rides, Marvine Lake Camp, Wilderness Pack Trips, Fishing Camps, hunts: Guided, Drop Camps. Lic 2657, Bonded, Insured. LOC: Marvine Trailhead, Meeker. www.TheCVD.com/sablemountain. 970-878-4765. Open 5/1-11/30. See our ad.

MESA VERDE AREA incl Canyon of the Ancients National Monument, Cortez, Mancos, Mesa Verde National Park — also see Dolores Area, Durango Area — Southwest Region

COLORADO WELCOME CENTER AT CORTEZ 928 E Main, Cortez CO 81321; 970-565-4048. www.TheCVD.com/welcomecortez.

MANCOS VALLEY CHAMBER OF COMMERCE 101 E Bauer Ave, Mancos CO 81328; 970-533-7434. www.TheCVD.com/mancosvisitor.

ANCIENT CEDARS MESA VERDE RV PARK ☆ ▲ ♠ ← Closest full Service RV Park directly across from Mesa Verde Nat'l Pk. BIG RIGS friendly: 30/50amp full hookup. Shaded or open sites. Tent area. Log camper cabins. Kid friendly-2 playgrounds. Adult seasonal pool/spa. Showers, laundry, groceries, rec hall. Good TV recep. Free WiFi. 34979 US 160, Mancos CO 81328. www.TheCVD.com/aamesarvpark. Discount can apply. 970-565-3517. weather permitting. Lodging: Open 3/15-10/31, \$65-\$67. Camping Open 3/15-10/31. Tent \$30-\$32. RV \$38-\$47.

CANYON TRAILS RANCH - GUIDED HORSE RIDES In Canyons of the Ancients. LQ horse: private corrals, electric, water. 10mi W of Cortez @ 13935 Road G. www.TheCVD.com/canyon-trails-ranch. 970-565-1499. Open 3/15-10/31.

ECHO BASIN RESORT - THE FOUR CORNERS' PREMIER CABIN AND RV RESORT A. First Ideal destination: family reunions and vacations: RV sites and cabins. Between Durango and Mesa Verde National Park where Mountains meet Mesas. 43747 Rd M, Mancos CO 81328. www.TheCVD.com/echo-basin-resort. 970-533-7000. Lodging: Open 5/1-11/1, \$150-\$300. Camping Open 5/1-11/1. RV \$40-\$50.

MANCOS STATE PARK (A. F. Trout fishing, 32 campsites, 2 yurts-propane heat. 970-533-7065. mancos.park@state.co.us. Lodging: Open All Year. Camping Open All Year.

PINE RIVER LODGE - OVERLOOKING BEAUTIFUL VALLECITO LAKE THE AT THE Cobins & vacation homes. 970-884-2563. See our ad under Durango.



Antelope • Bear • Deer • Elk • Moose • Mountain Goat Mountain Lion • Bighorn Sheep • Turkey, Grouse & Pheasant

MONTROSE AREA incl Black Canyon of the Gunnison National Park, Cimarron — also see Norwood, Ouray — Southwest Region

VISIT MONTROSE - VISITOR CENTER 107 S Cascade, Montrose CO 81402. www.TheCVD.com/visit-montrose. 970-497-8558.

ARROWHEAD MOUNTAIN LODGE, RESTAURANT AND BAR A The best kept secret in Coloradol" Secluded 12 room lodge, restaurant, bar. Near Black Canyon, Blue Mesa, Lake City. Fish, snowmobile! All backcountry activities. Half-way btwn Montrose and Gunnison off Hwy 50, borders Uncompany Provided Provest. www.TheCVD.com/arrowhead-lodge. 970-862-8206. Lodging: Open All Year, \$125-\$165.

BLUE MESA FISHING - GUIDED LAKE AND ICE-FISHING S Trophy Kokanee salmon, Brown, Rainbow, lake trout! 719-649-3378. See our ad under Gunnison.

COUNTRY LODGE: A WESTERN-THEMED HOTEL ⊨ IS Minutes to the Black Canyon of the Gunnison National Park. NON-SMOKERS ONLY. Kitchenettes. Pool Side Suites. OUTDOOR ADVENTURES TRAILS: Dirt Bike, Jeep, ATV. Jeff & Jennifer Anderson, hosts, welcomes you. 1624 E Main, Montrose CO 81401. www.TheCVD.com/countrylodge. 970-249-4567. Lodging: Open All Year, \$75-\$240, Off-season rates available.

KINGS RIVERBEND RV PARK AND CABINS ☆ ☞ ☆ ≦ BIG SITES, BIG ROADS, BIG RIGS! Pull-thrus, river sites, some shade, 50 amp. CABINS on river. WiFi. LPG. Birding, wildlife, sunsets, bike/walk trail. Fly-Fish River, Lake. HOME BASE: Black Canyon Nat'l Park, Curecanti Nat'l Rec Area, 4WD. Near: 18 hole golf, restaurants, Wal-Mart, mall. LOC: S on Hwy 550, W on Chipeta at Museum/Visitors Ctr, then 1/2mi to LAKE. 65120 Old Chipeta Tr, Montrose CO. www.TheCVD.com/riverbendry. 877-249-8235. Lodging: Open 4/15-10/31, Camping Open 4/15-10/31. Tent \$29. RV \$38-\$42.

MUSEUM OF THE MOUNTAIN WEST ➤ Guided tours, 28 HISTORIC BUILDINGS, huge collection of Old West artifacts, VENUE RENTAL: 68169 Miami Rd, Montrose CO 81401. www.TheCVD.com/museumwest. 970-240-3400. Open All Year.

YOGI BEAR'S JELLYSTONE PARK OF THE BLACK CANYON A P the way we offer a Family Friendly Atmosphere! "Yogi Bear" visits! In the heart of the Uncompanyre Valley in Montrose. Activities, Swimming Pool, Large Lodge Rooms, Propane Sales, Convenience Store. Spacious pull-thru, full hookup RV sites. Clean comfortable cabins. FREE WiFi. 22045 S Hwy 550, Montrose CO 81403. www.TheCVD.com/jellystone. 970-249-6382. Lodging: Open All Year, \$49. Camping Open All Year. Tent \$30. RV \$39.

NATURITA/NUCLA AREA incl Nucla — also see Dolores Area, Norwood, Ouray — Southwest Region

TOWN OF NATURITA - A VACATION DESTINATION TO TRAILS AND ADVENTURE → Buckeye Reservoir, San Miguel River, wildlife, petroglyphs, fish, ATV, dirt bike, hike. www.TheCVD.com/naturita-vacation. 970-865-2286.

TOWN OF NUCLA - A VACATION DESTINATION TO TRAILS AND ADVENTURE ﷺ ☞ ☞ ☞ ♥ ☞ Five miles north of the Unaweep Tabeguache Scenic Byway, Hwy 141: an adventure hub for the Uncompangre Plateau, San Juan & La Sal Mountains: hike, fish, off-road, snowmobile, mountain bike - we've got trails for everyone! Town Park is family friendly: covered pavilion & splash pad. 320 Main St, Nucla CO 81424. 970-864-7351. www.TheCVD.com/nucla-vacation.

UNAWEEP/TABEGUACHE INTERPRETIVE VISITOR CENTER ≈ र () Adventure is Waiting . . . at "The West End" of Montrose County . . . COLORADO! Fish, Hunt, Snowmobile, ATV, Camp, Hike, Hotel Rooms, Mtn Bike. LOCATION: 230 W Main St (Hwy 141), Naturita CO 81422. www.TheCVD.com/nucla-naturitavisitors. 970-865-2350.

RIMROCKER HISTORICAL SOCIETY MUSEUM AND BALLPARK AT HISTORIC URAVAN CO - CAMPGROUND AND DAY USE PARK Experience the cultural and natural history of the West End of Montrose County: Preservation and Interpretation. RV CAMPGROUND: Self contained RVs, no hookups, each site has a picnic table, BBQ grill, fire ring; along San Miguel River with ramp. www.TheCVD.com/rimrocker. 970-865-2100. Camping Open All Year.

NAVAJO LAKE incl Arboles

— also see Durango Area, Pagosa Springs Area — Southwest Region

NAVAJO STATE PARK ♠▲.♠ Reservoir: marina, fishing! Campsites, cabins. 970-883-2208. navajo.park@state.co.us. Lodging: Open All Year. Camping Open All Year.

NEDERLAND

- also see Allenspark, Boulder, Denver Mountain Area - North Central Region

CAROUSEL OF HAPPINESS - RESTORED 1910 LOOFF ► \$1/ride! 56 whimsical, hand-carved animals, turning to a 1913 Wurlitzer band organ. 20 Lakeview Dr, Nederland CO 80466. www.TheCVD.com/carousel. 303-258-3457. Open All Year.

NORTH FORK VALLEY incl Black Canyon of the Gunnison National Park, Hotchkiss, Paonia — also see Crawford, Delta, Grand Mesa Area, Grand Junction — Northwest Region

BROSS HOTEL: HISTORIC BED & BREAKFAST LODGING ⊨ ⊕ ⊕ ⊕ Historic charm, modern lodging amenities await you at the Bross Hotel, antique beds, delicious breakfasts in downtown Paonia, near Delta. Orchards, vineyards, wineries, wine tasting and countless outdoor adventures. www.TheCVD.com/bross-hotel-paonia. 970-527-6776. Lodging: Open 2/1-11/30, \$125-\$155.

HOTCHKISS INN MOTEL ⊨ Elegant rooms 'big city' comforts: 32- and 42-inch flat screen TV, refrig, microwave, WiFi, deluxe breakfast. 406 Hwy 133, Hotchkiss CO 81419. 800-817-1418. Lodging: Open All Year, \$90-\$140, Off-season rates available.

REDWOOD ARMS MOTEL AND RV PARK Along The West Elk Scenic Loop Scenic Byway. Large rooms: DirecTV HBO, a/c, coffeemaker, fridge, microwave. FREE WiFi. Full hookup RV sites, 30 amp svc. Family-run. LOC: 65 Hwy 133, Paonia CO, 81428. www.TheCVD.com/redwoodarms. 970-527-4148. Lodging: Open All Year, \$85-\$130. Camping Open 5/25-11/18. RV \$35-\$40.

NORWOOD

— also see Dolores Area, Montrose, Naturita/Nucla Area, Ouray
 — Southwest Region

HOTEL NORWOOD ALONG THE UNAWEEP-TABEGUACHE SCENIC BYWAY ⊨ I * Western Hotel: WiFi, flat-screen TV, mini-fridge, microwave. RESTAURANT. www.TheCVD.com/hotelnorwood. 970-327-0312. Lodging: Open All Year, \$85-\$95.

OURAY incl Ridgway

— also see Naturita/Nucla, Norwood , Silverton, Montrose Area — Southwest Region

OURAY CHAMBER RESORT VISITORS CENTER 1230 Main St, Ouray CO 81427; 800-228-1876. www.TheCVD.com/ouraychamber.

4J+1+1 RV PARK AND CAMPGROUND C In town. Walk to everything. 60+ YEARS, the Clark family welcomes you. 790 Oak St, Ouray CO 81427. 970-325-4418. Lodging: Open 5/1-10/15, \$50. Camping Open 5/1-10/15. Tent \$28. RV \$36-\$40.

OLD HUNDRED GOLD MINE TOUR - HISTORIC FIRSTHAND EXPERIENCE → ③ FREE gold panning! Guided tour into Galena Mountain. 5 miles E of Silverton. www.TheCVD.com/old100goldmine. 800-872-3009. See our ad under Silverton.

RIDGWAY STATE PARK 🛧 🖛 Campsites, 3 yurt/tents, swim, nature trails. 970-626-5822. ridgway.park@state.co.us. Lodging: Open All Year. Camping Open All Year.

PAGOSA SPRINGS AREA incl Chimney Rock National Monument — also see Durango Area, Navajo Lake, South Fork, Chama NM (Page 26) — Southwest Region

PAGOSA SPRINGS VISITOR CENTER 105 Hot Springs Blvd, Pagosa Springs CO 81147; 970-585-1200. www.TheCVD.com/pagosaspringsinfo.



FIRESIDE CABINS ON THE SAN JUAN RIVER ☆ ☆ ☆ ☆ ☆ ↑ ☆ ↓ 1 & 2 bedroom cabins on 10 acres: kitchens, bathrooms, gas fireplace, free WiFi, covered porches, BBQ grills. Private river fishing & tubing. Central covered hot tub. Gathering Area w/fire ring. PET friendly (Dogs & Horses) Corals/pasture and available. LOC: 1 mile East of the Pagosa Hot Springs toward Wolf Creek Pass @ 1600 East Hwy 160, Pagosa Springs CO 81147. www.TheCVD.com/firesidecabins. 970-264-9204. Lodging: Open All Year. \$125-\$220, Off-season rates available. See our ad.



Camp along the San Juan River Mountain Views • Private Fishing Ponds Paddle Boats • Large RV Sites • Cable TV • Game Room Relaxing, Quiet, & Fun!



OUTBACK MOUNTAIN ATVS Reperience the outback with breathtaking views and abundant wildlife Polaris ATVs, 6 passenger ranger crews 2/3/4 hour and full day rentals. Hunters, summer off-roaders welcome. www.TheCVD.com/outbackmtnatv. Open April-Nov (weather permitting). Reserve at 970-731-2880. Open All Year.

\$82-\$205, Off-season rates available. Camping Open 5/1-10/31. RV \$42-\$62.

PAGOSA RIVERSIDE CAMPGROUND AND CAMPER CABINS

RIVERBEND RESORT CABINS AND RV PARK A A PARK 30 minute drive to Pagosa Springs. 800-621-6512. See our ad under South Fork.

SPORTSMAN'S CAMPGROUND AND MOUNTAIN CABINS A Pith Quiet rural mountain setting! PETS STAY FREE! Spacious gravel shaded sites. Mountain Cabins. Groceries, ice cream, souvenirs, supplies. Near Pagosa Springs, 18mi N of US 160 on Piedra Rd. www.TheCVD.com/sportsmanssupplycamp. 970-731-2300. Lodging: Open 5/24-11/11, \$49-\$145. Camping Open 5/24-11/11. Tent \$21-\$25. RV \$30-\$46.

PARK COUNTY incl Alma, Fairplay, Spinney Mountain Reservoir — also see Bailey/Pine Area, Buena Vista Area, Pikes Peak West — North Central Region

TOWN OF FAIRPLAY 901 Main St, Fairplay CO 80440; 719-836-2622. www.TheCVD.com/fairplaytown.

BURRO DAYS: BURRO RACES, LIVE MUSIC ► July 26-28, 2019. Annual Fairplay event since 1949, we celebrate our mining past. In Fairplay, CO. www.TheCVD.com/burrodays. 719-836-2622 x 109. Open 7/26-7/28. See our ad on page 3.

HIGH ALPINE SPORTS IN THE COLORADO ROCKY MOUNTAINS © Summer, Fall, Winter, Spring! Licenses fishing/hunting, raft trips, outdoor gear. In Fairplay CO 80440. www.TheCVD.com/alpinesports. 719-836-0201. Open All Year.



SECOND HOME SECOND CHANCE VACATION HOME RENTALS Cory 2-BR Cabins to Luxurious 5-BR Mtn Lodges. Stay one night to one month! In the heart of the Colorado Rocky Mountains central to every outdoor activity imaginable. We also have rentals in Breckenridge. www.TheCVD.com/secondhome. 719-836-7039. Lodging: Open All Year, \$150-\$500. See our ad.

SPINNEY MOUNTAIN STATE PARK Sint DAY-USE ONLY PARK: FISHING IS KING. Waterfowl hunting. 719-748-3401. eleven.mile.park@state.co.us. Open 4/15-10/31.

WESTERN INN MOTEL AND RV PARK - VACATION IN SOUTH PARK = • * Indoor hot tub. www.TheCVD.com/westerninnrvpark. 877-306-3037. Lodging: Open All Year, \$70-\$80, Off-season rates available. Camping Open All Year. Tent \$14. RV \$25-\$30.

- PIKES PEAK AREA incl Cascade, Garden of the Gods Recreation Area, Green Mountain Falls, Manitou Springs, Pikes Peak National Landmark, Woodland Park
 - also see Colorado Springs Metro, Cripple Creek, Pikes Peak West
 South Central Region

GREATER WOODLAND PARK CHAMBER OF COMMERCE 210 E Midland Ave, Woodland Park CO 80866; 800-551-7886. www.TheCVD.com/woodlandpkchamber.

MANITOU SPRINGS CHAMBER OF COMMERCE, VISITORS BUREAU AND OED 354 Manitou Ave, Manitou Springs CO 80829; 800-642-2567. www.TheCVD.com/manitouspgchamber.

3B HISTORIC CABINS AND HORSEBACK RIDES At Log cabins rentals. Horseback rides with wranglers on mtn trails. 18mi W of CO Springs. 27640 N Hwy 67, Woodland Park. www.TheCVD.com/3b-cabins. 719-687-8899. Lodging: Open All Year.

COLORADO MOUNTAIN CABINS AND VACATION HOME RENTALS

★★★ Near cities & historic towns. We offer a wide variety of vacation homes to help you have relaxing & affordable getaways from rustic to modern, old western, antique to Native American. AMENITIES: privacy, kitchens, TV, DVDs, WiFi, fireplaces, decks, hot tubs, BBQ Grills. Near State Parks, National Forests, skiing, snowboarding, year round fishing. Some are Pet Friendly. Office in Woodland Park, CO. www.TheCVD.com/coloradomtncabins.866-425-4974;719-636-5147. Lodging: Open All Year, \$170-\$200, Off-season rates available.

COLORADO POWERSPORTS RENTALS AND SALES → ATVs, UTVs, Trailers. We have the equipment you need to explore! 719-282-1255. See ad under Colorado Springs Metro.

CRYSTAL KANGAROO CAMPGROUND - RVS ONLY! 📭 👬

Quiet. Overlooks Garden of the Gods. Near Pike National Forest. Many hiking trails nearby. Great fishing. World class golfing. In Manitou Springs CO. www.TheCVD.com/crystalkangaroo. 719-685-5010; 719-499-2107. Camping Open All Year. RV \$33.

FOUNTAIN CREEK RV PARK & CAMPER CABINS - OPEN ALL YEAR ✿ ♣ ★ ₩ WiFi. 719-633-2192. See our listing under Colorado Springs Metro.

GARDEN OF THE GODS TRADING POST ► CO's oldest and largest gift shop, art gallery. New outside Pavilion: sitting area and store. BALANCED ROCK CAFE: Buffalo Burger. 324 Beckers Ln, Manitou Spgs CO. www.TheCVD.com/gardengods. 719-685-9045.


LAKESIDE COTTAGES IN THE SHADOWS OF PIKES PEAK ACCONT Recently remodeled cottages are clean and comfortable with kitchens or kitchenettes, completely furnished. INCLUDES: linens, dishes, cooking utensils, coffeemakers, toasters, microwaves, cable TV, phones. Outdoor Hot Tubs for Private and Public Use! WALK TO: fishing, swimming, tennis, hiking trails, shops, ice skate. LOC: Green Mtn Falls CO 80819. www.TheCVD.com/lakesidecottages. 888-684-9576; 719-684-9576. Lodging: Open All Year, \$95-\$600, Off-season rates available.

LITTLE LUCK HOMESTEAD COTTAGE **A** R 3 BR cottage perfect for families. Open horse corrals. 720-851-8084. See our listing under Pikes Peak West.

LONE DUCK CAMPGROUND, CABINS AND FISHING POND ☆ ▲ → ↔ Hidden in a mountain valley along a stream. Hot showers. Shaded Tent sites. Camper cabins. Campfires. Heated pool, fishing pond, playground, splash pad, basketball court. Pancake Breakfast. WiFi! On-site ATV Guided Tours. LOC: I-25, exit 141, W on US 24 12mi, U-turn Hwy at 1st Green Mtn Falls exit, E on US 24 250yds. Cascade CO 80809. www.TheCVD.com/loneduck. 719-684-9907. Lodging: Open 5/1-9/30, \$68. Camping Open 5/1-9/30. Tent \$36. RV \$46-\$48.

LOST BURRO CAMPING AND LODGING ☆ A. P. & QUIET NIGHTS. Large RV and Tent Sites. Summer Cabins. 719-689-2345. See our listing under Cripple Creek. PIKES PEAK RESORT - WHERE LUXURY AND WILDERNESS MEET ☆ ☆☆ In a wilderness setting on 160-acre mountain ranch. 2- & 3-bedroom cabins each with a fireplace, private outdoor hot tub, washer/dryer, Smart TV & Free NetFlix. OFFICE: 9 CR 78, Woodland Park CO 80863. www.TheCVD.com/pikespeakresort. 888-687-9777. Lodging: Open All Year, \$290-\$340, Off-season rates available.

A Quality of Life from 1775-1920 through Restoration & Preservation



Visit the Carriage House to See a Display of When the Land Was Sacred

Page 22 Pikes Peak Area (continued) - Royal Gorge Area

ROCKHOUND ATV TOURS GUIDED → ⓒ See Pike National Forest on a rugged ATV our GUIDED TOURS give you an exclusive look into the history along our backcountry trails. Your family will enjoy trails that fit your abilities! LOC: 8825 W Hwy 24, Cascade, C0 80809. www.TheCVD.com/rockhoundatvrentals. 719-684-2408. Open All Year. See our ad under Colorado Springs Metro.

ROCKY MOUNTAIN LODGE CABIN ★ 2 CABINS: Kitchens, cable TV, DVD players, WiFi, outdoor hot tubs. Away from it all, close to sight-seeing, shopping, dining. In the mountains at Pikes Peak near Colorado Springs, Manitou Springs, Woodland Park. Weekly rates available. 4680 Hagerman Ave, Cascade CO 80809. www.TheCVD.com/rockymountainlodge. 719-684-2521. Lodging: Open All Year, \$75-\$225.

RV Sales, Services & Rentals

HELPFUL INFORMATION ON RV TYPES AND STYLES Conveniences range from the basics -- running water, cooking & bathroom facilities, and a power source (either electricity or liquid propane) to added comforts like air conditioning, entertainment systems and slide-out rooms. www.TheCVD.com/RVservices. See our ad on page 5.

PREMIER AUTO AND RV REPAIR, INC 10mi E of Colorado Springs, off Hwy 24. 24-hour assistant hotline: 719-425-2284. See our ad under Colorado Springs Metro.

PIKES PEAK WEST incl Divide, Eleven Mile Reservoir, Florissant, Florissant Fossil Beds National Monument, Lake George, Tarryall Reservoir — also see Cripple Creek, Park County, Pikes Peak Area — South Central Region

ELEVEN MILE STATE PARK A. Cun-crowded boating, fishing, waterfront campsites. 719-748-3401. eleven.mile.park@state.co.us. Camping Open All Year.

LITTLE LUCK HOMESTEAD COTTAGE **ARR** Near 11 Mile Rec Area and Mueller State Park. 3-bedroom cottage sleeps 6; perfect for families, affordable flat nightly rate, extended stay discounts. 6 open horse corrals, water, elec (2 w/12x12 loafing shed). Easy trailer parking. In Florissant. www.TheCVD.com/littleluckcottage. Call Debra: 720-851-8084. Lodging: Open 5/25-10/15, \$100-\$125.

MUELLER STATE PARK ♠ ▲ ♠ ※ Campsites. Full kitchen cabins-Save in Winter. 719-687-2366. mueller.park@state.co.us. Lodging: Open All Year. Camping Open All Year.

PLATORO

- also see Antonito
- South Central Region

POUDRE RIVER CANYON incl Bellvue — also see Fort Collins, North Park, Red Feather Lakes Area — North Central Region

BIGHORN CABINS ON THE POUDRE RIVER ☆☆☆☆ Cozy vacation rentals 42mi W of Ft Collins. Studio - 38R. Smoke-Free. Landscaped grounds. King or Queen beds, kitchens, microwaves, DVD, BBQ grills. Free WiFi. NO Ph - NO Pets. Rates Based on 2 people. Orin & Sally Carney. 31635 Poudre Canyon, Bellvue CO 80512. www.TheCVD.com/bighorncabins. 970-881-2142. Lodging: Open All Year, \$130-\$220.

GLEN ECHO RESORT - ALONG THE CACHE LA POUDRE RIVER ▲ ▲ ➡ ¥ 40 miles NW of Fort Collins. Rustic or modern cabins. 1 that sleeps up to 14 people. RV & Tent Camping, General/Gift store with gasoline, restaurant, Poudre's Pub & liquor store. All of this close to hiking trails, fishing lakes & rivers, hunting, ATV trails, wildlife, and more. Buy-one-get-one consecutive night for free November through April. Call 970-881-2208 for reservations. www.TheCVD.com/glen-echo-resort. Lodging: Open All Year, \$95-\$420, Off-season rates available. Camping Open All Year. Tent \$35. RV \$45.

PUEBLO incl Pueblo West

— also see Greenhorn Valley, Royal Gorge Area — South Central Region

GREATER PUEBLO CHAMBER & CVB 302 N Santa Fe Ave, Pueblo CO 81003; 800-233-3446. www.TheCVD.com/pueblochamber.

PUEBLO WEST CHAMBER OF COMMERCE 63 E Spaulding Ave, Pueblo West CO 81007. www.TheCVD.com/pueblowestchamber. 719-647-9086.

FORT'S RV PARK A Quiet, within city limits. Lg level tree-shaded pull-thrus w/patios. 30/50amp full hookups, phone hookups, laundry/showers. Boat, fish, swim, golf all within 10min. Walk to Greyhound Racing (satellite, season). Dy/wk/mon rates. Close to markets, restaurants, shop, RV repairs, LPG. 3015 Lake Ave, Pueblo CO 81004. www.TheCVD.com/fortsrvpark. 719-564-2327. Camping Open All Year.

HAGGARD'S RV CAMPGROUND Pull thru sites. Full hookups. WiFi, good cell phone reception. No GPSI 7910 W Hwy 50, Pueblo West CO 81007. 719-547-2101. www.TheCVD.com/haggards-rv-camp. Camping Open 3/1-10/31. RV \$27-\$37.

LAKE PUEBLO STATE PARK A. SWIM BEACH, marina, 401 campsites, hiking, biking trails. 719-561-9320. lake.pueblo.park@state.co.us. Camping Open All Year.

RED FEATHER LAKES AREA

— also see Fort Collins, Poudre River Canyon
 — North Central Region

LONE PINE REALTY VACATION RENTALS The total solution hideaways in Northern Colorado's Roosevelt National Forest. Unique, privately owned 1-5 bedroom homes. Fish stocked lakes and streams. Trail, horseback ride, mountain bike, XC-ski, tubing hill. 2 night Minimum. 50 miles NW of Fort Collins in Red Feather Lakes. www.TheCVD.com/Ionepine. 970-881-2500. Lodging: Open All Year, \$165-\$400.

RAMONA LAKE CABINS ☆ Family oriented. Modern Cabins, fireplaces, kitchens, Satellite TV. In Red Feather Lakes Village. Pets welcome. DAILY RATES. www.TheCVD.com/ramonalakecabins. 970-881-2964 Lodging: Open All Year.

RIFLE AREA incl Battlement Mesa, Parachute,	Silt
- also see Glenwood Springs, Grand Junction, Mee	ker
— Northwest Region	

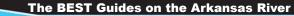
BATTLEMENT MESA GOLF CLUB - AFFORDABLE GOLF VACATIONS *4* 18-hole championship courses designed by Joe Finger & Ken Dye. A public course opened in 1987. Between Grand Junction and Glenwood Spring off I-70 near Rifle. www.TheCVD.com/battlement-mesa-golf. 970-285-7274. Open All Year. See ad on page 3.

RIFLE FALLS/RIFLE GAP/HARVEY GAP STATE PARKS A. & Campsites, boat, swim, hike. 970-625-1607. rifle.gap.park@state.co.us. Camping Open All Year.

RO	YAL GORGE AREA incl Cañon City, Coaldale, Cotopaxi,
F	Penrose,Texas Creek
-	– also see Colorado Springs Metro, Greenhorn Valley, Pueblo,Salida
1	Area, Westcliffe — South Central Region

CAÑON CITY CHAMBER OF COMMERCE Home of the world-famous Royal Gorge Bridge & Park. Year-round. family activities: fish (best fly fishing in the nation), boat, raft, bike, golf, hike, swim, camp, horseback ride, ATV trips, mountain climb. 403 Royal Gorge Blvd, Cañon City CO 81212; 800-876-7922. 403 Royal Gorge Blvd, Cañon City CO 81212. www.TheCVD.com/canoncitychamber. 800-876-7922.

ANDERSON JEEP RENTALS AND TOURS 🖘 WE RENT ADVENTURE! Jeeps, sideXsides. Full & Multi-Day Rentals. 719-539-3088. See our listing under Salida Area.





ARKANSAS RIVER TOURS - FAMILY FLOATS TO EXTREME

ADVENTURE We offer the highest-quality whitewater rafting river trips on the Arkansas River and the Gunnison Gorge. 1/4 to 3-day trips for all ages and abilities: from Family Floats to Extreme Adventures in the Royal Gorge region. 2 LOCATIONS: Cotopaxi CO and Cañon City CO. www.TheCVD.com/arkansasrivertours. 800-321-4352. Open 4/1-9/15. See our ad.



CLEAR CREEK RAFTING CO. ** Experience Colorado's Whitewater on the Arkansas River at the Royal Gorge. FREE WETSUIT USE! 800-353-9901. See our ad.

FLOYD'S RV PARK - CAMP IN THE PINES 📭 & 🕲 BIG Rig. Pull-Thru Sites. Good TV Reception. Phone hookups. Laundry, soft city water. LOC: Hwy 50, mp 293, 3mi E of Hwy 115. SCENIC DRIVES on Shelf Road or Phantom Canyon Road. NEAR: Fishing and boating. Floyd Fields welcomes you. 1438 N St (Hwy 50 East), Penrose CO 81240. www.TheCVD.com/floydsrvpark. 719-372-3385. Camping Open All Year. RV \$28.

INDIAN SPRINGS RANCH, LLP AND CAMPGROUND 🛦 🖙 🚈 🙂

Colorado's Geological Destination -- A Registered NATIONAL NATURAL LANDMARK FOR FOSSILS, weekend tours. 2,700 secluded acres. Showers, Free WiFi. Summer Outdoor Pool. CUSTOM EVENT PLANNING, use our mtg hall. Historic cabin. Hiking, mtn biking, rock-hounding. LOC: 5mi E of Cañon City on US 50, 3mi N on Hwy 67 (Phantom Canyon Rd), left turn at sign go 1+mi. www.TheCVD.com/indianspringsranch. Your hosts are the Thorson family, 719-372-3907. Camping Open 4/1-10/15. Tent \$30. RV \$40-\$50. See our ad pages 23 and 3.



719-372-3907 • www.IndianSpringsRanchCampground.com

MOONSHADOW RANCH Active Spacious 4 bedroom (sleeps 3-16) on 80 private acres. Family game room, play house, picnic pavilion, shooting range & more. www.TheCVD.com/moonshadow. 719-800-1671. Lodging: Open All Year, \$325-\$550.



Between the Royal Gorge Bridge and Salida. Mountain trails lead up 3,000 feet above the valley, awesome views. 719-275-7373. www.TheCVD.com/playdirtyatvtours. Open All Year. See our ad.

ROYAL GORGE CABINS - WHITEWATER RAFTING WITH ECHO CANYON -8 MILE BAR/GRILL ☆ A III>> In the Heart of Royal Gorge Country. Modern Cabins and Glamping Tent rentals just one hour from Colorado Springs near the Royal Gorge. Whitewater rafting with Colorado's preferred outfitter Echo Canyon River Expeditions on-site. Seasonal restaurant on-site, incredible mountain views. 45054 Hwy 50 W, Cañon City CO 81212. www.TheCVD.com/echocanyoncamp. Free activity concierge service: 800-748-2953. Lodging: Open All Year, \$179-\$539. Camping Open 5/1-9/15. Tent \$49.



ROYAL GORGE DINOSAUR EXPERIENCE: DINOSAUR MUSEUM AND ACTIVITY CENTER ► ☺ Interactive dinosaurs, museum activity center and two engaging ropes courses in Canon City. Come learn why our area is famous for dinosaur discoveries in a guided museum tour. Full scale outdoor animatronic dinosaur park. www.TheCVD.com/dinosaur-experience. 719-275-2726. Open 3/1-12/31. See our ad.



ROYAL GORGE RAFTING, ZIP LINE TOURS, VACATION RENTALS, WHITE WATER BAR AND GRILL ##1#1 Royal Gorge Rafting and Zip Line Tours. Book our #1 rated seamless Vacation Packages. World Class Rafting through the Royal Gorge and Bighorn Sheep Canyon along the Arkansas River One Location - 100% Fun! Between Salida and Canon City along the Arkansas River. US Hwy 50, Cañon City CO 81212. www.TheCVD.com/rgrafting. 719-275-7238. Open All Year. See our ad.



SALIDA AREA incl Howard, Poncha Springs — also see Buena Vista Area, San Luis Valley-Northern, Royal Gorge Area — South Central Region

SALIDA CHAMBER OF COMMERCE 406 W Hwy 50, Salida CO 81201. 877-772-5432. www.TheCVD.com/salidachamber.



ALL SEASON ADVENTURES INC. - SNOWMOBILE AND ATV RENTALS AND TOURS & RIDETHE DIVIDE to 12,000' elevation! RENT: by the hour, 1/2-day, full-day, weekly. INCLUDE: helmets, instruction. PICK UP: Our office or delivered IN OUR AREA. 10238 Hwy 50, Poncha Springs CO 81242. www.TheCVD.com/allseasonrentals. 888-530-0651; 719-530-0651. Open All Year. See our ad.

ANDERSON JEEP RENTALS AND TOURS Some We Rent ADVENTURE! Jeeps, motorcycles and sideXsides! Guided Jeep Tours to Private mines and rock hounding claims. Home of Rocky Mountain Jeep Rentals serving Salida and Buena Vista. Full and Multi-Day Rentals. 4WD high mtn passes. Easy to aggressive trails. 345 W Hwy 50, Salida CO 81201. www.TheCVD.com/andersonmotorrental. 719-539-3088. Open All Year.

ARK VALLEY MOTOR SPORT RENTALS: JEEPS, ATVS, UTVS, MOTORCYLES S→S Diverse Rental Fleet. We know the Collegiate Peaks. 17897 Hwy 285; 12mi N of Salida. www.TheCVD.com/ark-valley-rentals. 719-530-7420. Open All Year.

ARKANSAS HEADWATERS RECREATION AREA ▲ . ♣ ₩ 152 miles along the Arkansas River: camp, fish. 719-539-7289. ahra@state.co.us. Camping Open All Year.

ARKANSAS RIVER TOURS - FAMILY FLOATS TO EXTREME ADVENTURES ### 1/4 to 3-day trips. 800-321-4352. See our ad under Royal Gorge Area.

ARROWHEAD POINT CAMPGROUND, CABINS AND RV PARK 金ム のうで そうな いしり Park 金ん のう いってい Park かい Park Area.

BROWNS CANYON AERIAL ADVENTURE PARK © Zip * Jump * Swing * 66Aerial Elements. Add Rafting Trips. 888-691-8531. See our ad under Colorado Springs.

CHALETS AT TUDOR ROSE - LUXURY LODGE STYLE CABINS CABI

CITY OF SALIDA HOT SPRINGS AQUATIC CENTER CO's largest indoor hot spgs pool! Soak, Swim, Play in 86-102°. Rent pvt natural hot baths. 410 W Rainbow Blvd, Salida CO 81201. www.TheCVD.com/salidahotsprings. 719-539-6738. Open All Year.

CREEKSIDE CHALETS AND CABINS: YEAR ROUND OUTDOOR ADVENTURE ↑ ↑ Next to North Fork of the South Arkansas River. Vacation btwn Salida and Monarch Mtn Ski Area. Full kitchen, open living room, WiFi, gas frpl, private hot tub. PET FRIENDLY! 16724 Hwy 50 W, Salida CO. www.TheCVD.com/creekside-chalets-cabins. 719-539-6953. Lodging: Open All Year, \$159-\$309, Off-season rates available.

PLEASANT VALLEY RV PARK OF HOWARD ☆ ☞ ♡ Full hookups on the Arkansas River, private fishing access. WiFi. Level 50amp sites, most pull-thrus. No campfires. Fishing Retreat Cabin: 1-BR, 1-bath, dining nook, full kitchen, living room, deck. LOC: 14mi E of Salida in Howard, off Hwy 50. www.TheCVD.com/pleasantvalleyrvpark. 719-942-3484. Lodging: Open All Year, \$65-\$125. Camping Open All Year. RV \$45.



SNOWY PEAKS RV PARK 🛧 🗣 State RV & tent sites, trees. Clubhouse, campfires. 800-954-8481. See our ad under Buena Vista Area.

SAN LUIS VALLEY: NORTHERN incl Crestone, Saguache — also see Alamosa Area, Salida Area — South Central Region

CRESTONE INN - PRIVATE SUITES IO0% SMOKE FREE! 1 or 2 BR, kitchen, TV, WiFi. In Crestone: 24 spiritual centers. Near Great Sand Dunes Nat'l Pk, hot springs. www.TheCVD.com/casadelsoulcondos. 719-256-5788. Lodging: Open All Year, \$115-\$155.

PATHFINDERS 4X4 JEEP RENTALS AND TOURS See Be a PathFinders get off the beaten path discover our mountains! Tours inside Great Sand Dunes National Park! In Saguache CO 81149. www.TheCVD.com/pathfinders-tours. 719-496-6288. Open All Year.

Page 24 Silverton - Stonewall

(Symbols: see Legend pg. 5 and 16)

SILVERTON

— also see Durango Area, Ouray
 — Southwest Region

SILVERTON CHAMBER OF COMMERCE 414 Greene St, Silverton CO 81433; 800-752-4494. www.TheCVD.com/silvertonchamber.

FARABEE JEEP RENTAL ㅎㅎ Off-road-ready Jeep Wranglers! LOC: Colorado - Lake City, Silverton; California - Death Valley. 877-970-5337. Open All Year.



OLD HUNDRED GOLD MINE TOUR - HISTORIC FIRSTHAND EXPERIENCE

► ② A FAMILY EXCURSION! Guided tour into Galena Mountain. See gold, crystals, minerals. Easy walk spacious tunnels, well lighted, safe, state inspected. Picnic area. Mining demonstrations. FREE GOLD PANNING! LOC: 5mi E of Silverton @ Hwy 110 & CR 4. www.TheCVD.com/old100goldmine. 800-872-3009. Open 5/4-10/6. See our ad.



SAN JUAN BACKCOUNTRY TOURS AND RENTALS ♣ ↔ ♥ ③ Our guides are FUN! Tour majestic San Juan Mountains: 4x4, UTV, ATV, or Jeeps. From 9,300 to 13,000 feet. Learn Silverton's history. Tour guides will take you to the best fishing. Book our 3-Day ATV Adventure Tour! Guided Hikes: We drive you up in our 4-wheel drive vehicle and drop you at The Colorado Trail. TripAdvisor 2018 Certificate of Excellence. In Silverton CO 81433. www.TheCVD.com/sanjuanbackcountry. 800-494-8687; 970-387-5565. Open 5/1-10/31. See our ad.



SOUTH FORK VISITOR CENTER 28 Silver Thread Lane, South Fork CO 81154. www.TheCVD.com/southforkinfo. 719-873-5512.

ALPINE TRAILS RV PARK, CABIN AND JEEP RENTALS A. P. RV and tent sites. in South Fork quiet away from Highway. www.TheCVD.com/alpine-trails-rv-park. 719-873-0261. Lodging: Open All Year, \$120. Camping Open 5/26-9/16. Tent \$20. RV \$29-\$36.

ARBOR HOUSE INN BED & BREAKFAST ON THE RIVER ♠ ♥ ↔ Beautiful inn in gorgeous riverside setting. Five rooms: king, queen or twin beds; private bath; sat TV; DVD player; WiFi; mini-fridge. Romantic Honeymoon Suite w/fireplace, whirlpool tub. Outdoor hot tub, picnic areas, firepits. On-site fishing, full breakfast. COTTAGE ON THE CREEK VACATION RENTAL for private, extended stays. 31358 US Highway 160, South Fork CO 81154. www.TheCVD.com/arborhouse. 719-873-5012. Lodging: Open All Year, \$145-\$325.

COTTONWOOD COVE GUEST RANCH: CABINS, RV PARK, JEEPS, HORSE RIDES A *** ** CABINS w/kitchens. 719-658-2242. See our listing under Creede.



DOC'S OUTDOOR SPORTS AND SKI RENTALS S→ Sell service ski shop, sporting goods store, fishing tackle. Near Wolf Creek Ski Area. LARGEST RENTAL FLEETS IN AREA: skis, snowboards, snowshoesl Licenses Sold: Hunt and Fish. Great selection: t-shirts, sportswear, sporting equipment. Accessories: trail maps, backpacks, guns, ammo for hunting. Sample our freshly made fudge. 31101 W Hwy 160, South Fork CO 81154. www.TheCVD.com/docs. 800-225-9653; 719-873-5151. Open All Year. See our ad. FUN VALLEY FAMILY RESORT: CABINS, RV PARK, CAMPGROUND **A** On Hwy 160, West of South Fork. www.TheCVD.com/fun-valley-family. 719-873-5566. Lodging: Open 5/23-9/14, \$66-\$225. Camping Open 5/23-9/14. Tent \$25. RV \$21-\$55.

LAZY BEAR CABINS ★ Real Colorado - Ski, ATV, Fish, surrounded by National Forests. Stand alone cabins In-town. FREE WiFi. www.TheCVD.com/lazybear. 719-873-1443. Lodging: Open All Year, \$75-\$110, Off-season rates available.

PEACOCK MEADOWS RIVERSIDE RV PARK . ♣ ★ Big Rig RV Park on Rio Grande near Wolf Creek Skiing. ATV, Fish, 4WD, Snowmobile, Hunt. 29059 Hwy 160 in South Fork. www.TheCVD.com/peacock-rv. 786-453-7380. Camping Open All Year. RV \$32-\$46.



South Fork, Colorado Cabins & RV Park

Fishing, Hunting, Skiing & Snowmobiling Fireplaces, Hot tubs & Pet Friendly

Home of National Lampoon's "Kamp Komfort"

www.riverbend-resort.com 1-800-621-6512

RIVERBEND RESORT CABINS AND RV PARK 🕁 🛦 📭 🗶 🐋 🛸 💌

1 mile of private stocked river frontage. Mountain setting. RV hookups, 50 amp. Cabins with fireplace, deck, kitchen. Hot tub, playground, club house, game room, WiFi, TV, laundry. PET FRIENDLY! Wolf Creek Ski Packages. Daily, weekly, monthly rates. LOC: 3 miles SW of town; 33846 W Hwy 160, South Fork CO 81154. www.TheCVD.com/riverbendresort. 800-621-6512; 719-873-5344. Lodging: Open All Year, \$96-\$230, Offseason rates available. Camping Open 5/1-11/1.Tent \$33. RV \$40-\$42. See our ad.

SOUTH FORK CAMPGROUND AND RV RESORT A. Lg shady sites along Rio Grande River. www.TheCVD.com/southforkcamp. 800-237-7322; 719-873-5500. Lodging: Open 5/1-10/1, \$32. Camping Open 5/1-10/1. Tent \$30. RV \$36-\$45.

SOUTH FORK LODGE, CABINS AND RV PARK TO AN Quiet intown; near Rio Grande Nat'l Forest. ON-SITE: Hot tub, cabins w/kitchens, 30/50 amp full hookup RV sites. NEAR: Gold Medal fishing, championship golf, hike, bike, ATV, hunt, XC or downhill ski, snowshoe, snowmobile. Walk to shops and restaurants. Rec Room (seasonal) for family reunions and groups. 0364 W Hwy 149, South Fork CO 81154. www.TheCVD.com/southforklodge. Suzette and David Pohl: 719-873-5303. Lodging: Open All Year, \$79-\$145, Off-season rates available. Camping Open 5/1-10/31. RV \$39.

WOODS & RIVER RV PARK ▲ ♠ Big Rigs EZ access along the Rio Grande River. 877-354-6922. See our ad under Del Norte.

STEAMBOAT SPRINGS AREA incl Clark, Hayden — also see Craig, Yampa — Northwest Region

ELKHEAD RESERVOIR STATE PARK A. Campsites, swim, fish, boat! Nature trails, wildlife. 970-276-2061. elkhead.park@state.co.us. Camping Open 4/1-11/1.

RABBIT EARS MOTEL - STEAMBOAT SPRINGS → ★★ ★ DCATION! LOCATION! LOCATION! Private balcony rooms overlooking the Yampa River. FREE HIGH-SPEED WiFi, continental breakfast, parking! 32-inch Flat Screen TV, coffeemaker, refrigerator, microwave, hair dryer. Pets welcome! Across from Hot Springs Pool; discount passes available. Walk downtown restaurants, shops. Near skiing. 201 Lincoln Ave, Steamboat CO 80477. www.TheCVD.com/rabbitearsmotel. 800-828-7702; 970-879-1150. Lodging: Open All Year, \$79-\$179, Off-season rates available.

STEAMBOAT LAKE/PEARL LAKE STATE PARKS A Pishing. 970-879-3922. steamboat.lake@state.co.us. Lodging: Open All Year. Camping Open 5/26-10/31.

STEAMBOAT SPRINGS KOA ALONG THE YAMPA RIVER A. P. Cabins: camper or housekeeping. Full Hookup RV sites. www.TheCVD.com/steamboat-koa. 800-562-7782. Lodging: Open All Year, \$49-\$94. Camping Open All Year. Tent \$20-\$35. RV \$40-\$58.

YAMPA RIVER STATE PARK A. Rear Hayden, campsites, tipis. River kayak, raft, nature trail! 970-276-2061. yampa.river@state.co.us. Camping Open 4/17-12/1.

STERLING

— also see Julesburg, Fort Morgan, Yuma — Eastern Region

STERLING TOURIST INFO CENTER 102 N Riverview Rd, Sterling CO 80751. www.TheCVD.com/sterlinginfo. 800-544-8609.

NORTH STERLING STATE PARK ▲. ■ Reservoir: boat, fish, campsites, nature trails, wildlife. 970-522-3657. north.sterling.park@state.co.us. Camping Open All Year.

STONEWALL incl Weston — also see Cuchara Valley Area, Trinidad

- South Central Region

STONEWALL VIEW CABINS - A RESTFUL VACATION ♠ S Discover CO's secret at foot of Stonewall Rock Formation. Fully furnished, kitchen, TV, WiFi. www.TheCVD.com/stonewallview. Lodging: Open All Year, \$95-\$120.



52 Peaks are 14,000 feet above sea level or higher

For more Fun Facts & information on dealing with high altitude visit TheCVD.com/funfacts/#facts

SUMINIT COUNTY incl Breckenridge, Copper Mountain, Dillon, Frisco, Keystone, Silverthorne — also see Kremmling — North Central Region

COLORADO WELCOME CENTER AT SILVERTHORNE 246-V Rainbow Dr, Silverthorne CO 80498; 970-468-0353. www.TheCVD.com/welcomesilverthorne.

SUMMIT CHAMBER OF COMMERCE Serving Mountain Communities: Breckenridge, Copper Mountain, Dillon, Frisco, Keystone, Silverthorne. www.TheCVD.com/summitchamber. Call us today: 970-668-2051.



A LIQUID DESCENT WHITEWATER RAFTING **** Owned and operated by experienced river professionals who are passionate about providing you with a fantastic river experience. Trips on a variety of CO rivers: relaxing float trip with gorgeous scenery, abundant wildlife, riverside hot springs, or extreme whitewater. www.TheCVD.com/liquiddescent. 866-568-1369. Open 5/15-9/15. See our ad.

A-1 VACATION RENTALS: MOUNTAIN HOME AND ROMANTIC GETAWAYS

★ ★ Cozy condos to large luxury homes in Dillon, Frisco, Keystone, Silverthorne. 2-14 people units; 20-100 people complexes. All condos and vacation homes are fully equipped with everything you'll need. On free local transportation system; within 20min to 4 ski areas. PLAN TODAY: www.TheCVD.com/alvacation. 800-944-5994. Lodging: Open All Year, \$99-\$899, Off-season rates available.

COPPER MOUNTAIN RESORT - RAISED ON COLORADO Result Ski/Ride! KIDS SKI FREE Programs. Season Pass Deals. YEAR ROUND FUN: Winter & Summer getaways. www.TheCVD.com/skicoppermountain. 866-841-2481.

FRISCO INN ON GALENA - A COLORADO MOUNTAIN B&B ⊨ ♠ ♥ Beautifully appointed comfortable rooms: 49-inch 4K HDTV, DVD player. FREE WiFi. Full gourmet breakfast and afternoon wine, cheese, Hors D'oeuvres, dinner. RELAX: luxurious common area; hot tub, sauna. Mt. Royal Spa and Wellness Center is on site. Select nights LIVE entertainment. LOC: In Frisco, 1/2 block off Main Street. www.TheCVD.com/friscogalena. 855-237-4726. Lodging: Open All Year, \$129-\$339.

GRAND WEST VILLAGE ☆☆ Attached-cabins, vacation homes near Summit County. www.TheCVD.com/grand-west. See our listing under Leadville/Twin Lakes.







— also see Stonewall, Walsenburg — South Central Region

COLORADO WELCOME CENTER AT TRINIDAD 309 Nevada Ave, Trinidad CO 81082; 719-846-9512. www.TheCVD.com/welcometrinidad.

TRINIDAD & LAS ANIMAS COUNTY CHAMBER OF COMMERCE 136 W Main St, Trinidad CO 81082; 719-846-9285. www.TheCVD.com/trinidadchamber.

GEARS RV PARK, CONVENIENCE STORE, EXIT 30 RESTAURANT FULL hookups. LOC: Off-I25 Ex 30, 27201 CR 63.1, Aguilar CO 81020. 719-680-0861. www.TheCVD.com/gears-rv-park. 970-524-7344. Camping Open All -Year. RV \$25.

TRINIDAD LAKE STATE PARK A. Camp, fish, boat, self-guided nature hikes, nature programs. 719-846-6951. trinidad.lake@state.co.us. Camping Open All Year.

VAIL AREA incl Eagle, Minturn, Wolcott

SWEETWATER

— also see Gypsum, Sweetwater — Northwest Region

EAGLE VISITOR & INFORMATION CENTER 100 Fairgrounds Rd, Eagle CO 81631. www.TheCVD.com/eaglevisitorcenter. 970-328-6464.



AJ BRINK OUTFITTERS AT SWEETWATER LAKE Sim → Horseback rides, pack trips, winter rides. 970-524-7344. See our listing under Sweetwater. See our ad.



AUNT SARA'S RIVER DANCE RV RESORT & CAMPGROUND A. 序氧象 40mi W of Vail: SKI VAIL, BEAVER CREEK! 720-933-9212. See our listing under Gypsum. See our ad.

MINTURN ANGLERS: FLY-SHOP IN MINTURN MA Hardest working guides in Vail Valley. Wade and Float Trips, Full Service Fly Shop. No experience. Kids 6 + welcome! LOC: Minturn CO. www.TheCVD.com/minturn-anglers. 970-827-9500. Open All Year.



SAGE OUTDOOR ADVENTURES: RAFTING, ATVING, SNOWMOBILING, HORSEBACK RIDE, FISHING 《京帝帝祇論 20min W of Vail and Beaver Creek Resorts in Colorado's Rocky Mountains. SUMMER and WINTER Vail Valley Activities: ATV, Snowmobile, horseback ride. PLUS Eagle River: raft, kayak, tube, fish. HQ in Dotsero. www.TheCVD.com/sageadventures. 970-476-3700. Open All Year. See our ad.

SYLVAN LAKE STATE PARK ☆▲.₽ Campsites, winter cabins, summer yurts. 970-328-2021. sylvan.lake.park@state.co.us. Lodging: Open All Year, Camping Open All Year.

WALDEN (NORTH PARK) — also see Grand Lake Area, Poudre River Canyon — North Central Region

— also see Grand Lake Area, routile River Canyon — North Central Region

ANTLERS INN, MAJESTIC SUITES AND RIVER ROCK CAFÉ

HM 2000 気 みぎり 1 1 2 2 2 Charming Main Street hotel, known for its breathtaking parlor, service, incredible food and a great nights sleep. 3 Majestic Suites adds to our charm. BANQUET FACILITIES: Retreats, meetings, weddings, family gatherings. OUTDOOR ADVENTURE: Within a short drive or walking distance -- Hunt, Fish, ATV, XC-Ski, Snowmobile, Hike, View Wildlife. 466 Main St, Walden CO 80480. www.TheCVD.com/antlersinn. 970-723-4670. Lodging: Open All Year, \$89-\$198, Off-season rates available.

LAKE JOHN RESORT RV PARK AND CABINS A FISHING DESTINATION Walk to Lake John for Colorado's best trout fishing. LAKE VIEWS! Cabins: kitchenettes, utensils, showers, heat, linens. Full hookup pull-thru RV sites. Big/ small game hunting. General Store, Bait/Tackle Shop. Public Land Trails: hike, horse, snowmobile, XC ski. 2521 CR 7A, Walden CO 80480. www.TheCVD.com/lakejohnresort. CALL FOR INFORMATION: hunting, fishing and the weather: 970-723-3226. Lodging: Open All Year, \$90-\$200. Camping Open All Year. RV \$35-\$60.

NORTH PARK INN AND SUITES 🏚 🛏 🐋 😹 🔬 🏄 🏄 🏄

Very Clean! 38 units total (Sleeps 140). 18 interior entrances: 32 inch TV, fridge, micro, coffee, custom log furniture, table/desk with chair(s). 18 exterior entrances: 1, 2 and 3-bedrooms, 15 with kitchens - dishes, fridge, stove/oven, table, chairs, coffee, toaster, 22 inch or 32 inch TV. Two 1,300 sqft cabins sleep 8, 42 inch TV, full living room, full kitchen - dishes. ALL HAVE: pillow-top beds, air conditioning, control your own heat, phone FREE local calls, alarm clock, Dish Network - 80+ channels, HBO. AMENITIES: Inside hot tub, guest laundry, ice, vending machine, FREE WiFi, hairdryer, iron/board, trailer and semi parking, diesel plugs. FREE heated garage to work on your snowmobile. Short walk to Family Dollar and 4 Restaurants. Family owned and operated: Dave and Rachel Hendrix. 625 Main Street, Walden CO 80480. www.TheCVD.com/northparkinn. 970-723-4271 - ext 6. Lodging: Open All Year.

STATE FOREST STATE PARK AAR Moose is our claim to fame. Campsites. 970-723-8366. state.forest@state.co.us. Lodging: Open All Year. Camping Open All Year.

WALSENBURG

also see Cuchara Valley Area, Greenhorn Valley, Trinidad South Central Region

DAKOTA CAMPGROUND . Long, wide level pull-thrus. Walsenburg CO 81089; 719-738-9912. Camping Open All Year. See BIRCO RV Parts & Services below.

LATHROP STATE PARK A. Campsites, fishing - 2 lakes, 9-hole golf course, hiking trails. 719-738-2376. lathrop.park@state.co.us. Camping Open 4/19-10/16.

RV Sales, Services & Rentals

HELPFUL INFORMATION ON RV TYPES AND STYLES Conveniences range from the basics -- running water, cooking & bathroom facilities, and a power source (either electricity or liquid propane) to added comforts like air conditioning, entertainment systems and slide-out rooms. www.TheCVD.com/RVservices. See our ad on page 5.



BIRCO RV PARTS AND SERVICES AT DAKOTA CAMPGROUND R Need Emergency Service? CALL US 719-738-9912! Complete RV Parts & Services shop with a mechanic on duty! ALL RV SITES: Pull-Thrus, Water, Electric, Sewer, Room for Slide-outs. Propane available. www.TheCVD.com/dakotacamp. Camping Open All Year. Tent \$20. RV \$30. See our ad.

WESTCLIFFE (WET MOUNTAIN VALLEY)
— also see Greenhorn Valley, Royal Gorge Area
— South Central Region

CUSTER COUNTY VISITOR'S CENTER 107 N 3rd St, Westcliffe CO 81252; toll-free 877-793-3170. www.TheCVD.com/custerchamber.

ALPINE LODGE - DINNER RESTAURANT, LOUNGE, MOUNTAIN CABINS the state of the

Cristo mountains! 2-bedroom quaint cabins have kitchenette and private bath. Excellent steaks, seafood, pasta, sandwiches. Pet friendly. 6848 CR 140, Westcliffe CO 81252. www.TheCVD.com/alpinelodgewestcliffe. 719-783-2660. Lodging: Open All Year, \$100.

HILLSIDE COLORADO COTTAGES AND WEDDING VENUE COZV cottages. Historic Hall. Huge views, starry skies in Wet Mtn Valley. 12mi S of the Arkansas River. www.TheCVD.com/hillside-cottages. 970-631-3786. Lodging: Open All Year.

LAMP POST LODGE - COUNTRY LIVING 🛏 🛱 A refreshing country lodge in Westcliffe, a historic town at the base of the Sangre de Cristo Mountains. Pet-Free. www.TheCVD.com/lamp-post-lodge. 719-783-2876. Lodging: Open All Year.

WINTER PARK incl Fraser,	Tabernash
— also see Grand Lake Area	
— North Central Region	

WINTER PARK & FRASER CHAMBER 78841 Hwy 40, Winter Park CO 80482; 800-903-7275. www.TheCVD.com/winterparkchamber.

BEST WESTERN ALPENGLO LODGE - PET FRIENDLY Breakfast. Hot Tub. Central Winter Park: 78665 Hwy 40. www.TheCVD.com/bwalpenglo. 970-726-8088. Lodging: Open All Year, \$95-\$192, Off-season rates available.

COLORADO ADVENTURE PARK - FAMILY SNOW ADVENTURE © Spend the day in Fraser, laughing while tubing or double tubing a snowy hill, the fastest, largest, and safest! Mini-snowmobile; a Snowscooter adventure for kids under 5ft and 90lb or less. 5 minutes from Winter Park Ski Resort off Hwy 40. www.TheCVD.com/sledwinterpark. 970-726-5779. Open 11/21-5/12. See our ad on page 27.

EASTER SEALS COLORADO-ROCKY MOUNTAIN VILLAGE to Kit & Minutes to Winter Park. 303-569-2333 ext 301. See our listing under Denver Mountain Area.



GRAND ADVENTURES OUTDOOR ACTIVITY CENTER:

SNOWMOBILING AND ATVING The A Groomed Snowmobile Trails to the Continental Divide in Grand County CO. IN WINTER, we offer guided or unguided snowmobiling at 3 GREAT LOCATIONS: Winter Park, Fraser Valley, and Grand Lake. GUIDED TOURS: Winter Park Mountain Lodge across from the ski area and Fraser Valley at Trailblazers Snowmobile Tours. UNGUIDED RENTALS: Winter Www.TheCVD.com/grandadventures. CALL TODAY 970-726-9247. Open 11/25-4/15. See our ad.

HIGH COUNTRY STAMPEDE RODEO ► July 6, 13, 20, 27; Aug 3, 10, 17, 2019. John Work Arena, Fraser. Barrel racing, bull riding, team roping, specialty acts & more. Western BBQ. www.TheCVD.com/highcountyrodeo.Tickets & info: 970-449-9040.

SNOW MOUNTAIN RANCH® - YMCA OF THE ROCKIES A think A slice of heaven, over 5,000 acres. Family vacations, reunions. Horseback ride, swim, snowshoe, tube, XC ski. www.TheCVD.com/ymcasnowmountain. 888-613-9622. Lodging: Open All Year, \$84-\$549. Camping Open 5/28-9/25. Tent \$53. RV \$59.

YAMPA incl Oak Creek - also see Steamboat Springs Area - Northwest Region

STAGECOACH STATE PARK A. Reservoir-820-acre, marina, fishing, hiking. 92 Campsites. 970-736-2436. stagecoach.park@state.co.us. Camping Open All Year.

YUMA incl Wray also see Sterling - Eastern Region

WRAY CHAMBER OF COMMERCE 110 East Third St, Wray CO 80758; 970-332-3484. www.TheCVD.com/wraychamber.

WRAY HITCH'N POST RV PARK AND CAMPGROUND . Paceful retreats. Outdoor adventure. Full hookup pull-thru sites. www.TheCVD.com/wray-rv-park. 34172 Hwy 385, Wray. 970-332-3128. Camping Open All Year. Tent \$17. RV \$30-\$32.






VILLAGE OF CHAMA, NEW MEXICO S 🗩 🗉 🚣 🏂 High in the Rocky Mountains of New Mexico lies our vacation gem; historic Chama is a diverse valley region stretching from the Colorado border to the Tierra Amarilla Valley. FAMOUS FOR OUR: Art, culture, Historic Railroad Depot & Train Ride, outdoor recreation, and the best fly-fishing in New Mexico -- our Rio Chama. Funding provided by Village of Chama Lodgers Tax. www.TheCVD.com/chama505. 800-477-0149. See our ad.

CUMBRES AND TOLTEC SCENIC RAILROAD ► © Let's get steamy! Explores 64 miles of National Forest. Reservation: 888-CUMBRES (888-286-2737). Open 5/25-10/20.

RIO CHAMA RV PARK IN NORTHERN NEW MEXICO 🔥 📭 🔊 20 river view sites. 7mi S of Colorado on Scenic Hwy 17, 2 blocks North of Train depot. Stay here, ride or take photos of the Narrow Gauge Train as it steams over the river on a historic bridge by our Park. Club room. Pavilion. WiFi. Tree shaded grassy sites, 30/50amp, 60' pullthrus, area for tenters. Excellent fishing nearby. Within day's drive: Santa Fe, Taos, Mesa Verde, Sandia Peak, Pikes Peak. LOC: 182 N Hwy 17, Chama NM 87520. www.TheCVD.com/riochamarv. 575-756-2303. Camping Open 5/1-10/15. Tent \$16. RV \$27-\$43.

(Symbols: see Legend pg. 5 and 16)





Outdoorsy

The Largest & Most Trusted RV Rental Marketplace

www.outdoorsy.com | 1-877-723-7232



EXPLORE - A Treasure Trove of COLORADO HERITAGE **DISCOVER** - Your Inner Propsector as you PAN FOR GOLD **SHARE** - The bounty of our HISTORIC MOUNTAIN COMMUNITY



Photo credit: Alan Cole





Photo credit: Christa Hogan

tripadviso

Just 35 minutes from Denver's Union Station. Open Daily

Book your visit now at ArgoMillTour.com or 303-567-2421